
MOHALE'S HOEK

DISTRICT COUNCIL













HANDBOOK

MOHALE'S HOEK DISTRICT COUNCIL

LOCAL GOVERNMENT DISTRICT INFORMATION HANDBOOK

June 20**09**

A COMPILATION OF CRUCIAL INFORMATION FOR THE DISTRICT (DISAGGREGATED COUNCIL-WISE)



Ministry of local Government and Chieftainship Department of Planning Kingdom of Lesotho



German Technical Cooperation

Information Handbook 2009

HANDBOOK

Prepared by: Department of Planning, Ministry of Local Government and Chieftainship

Supported by: GTZ Lesotho


The Ministry of Local Government and Chieftainship (MOLGC) through its Department of Planning, remains the owner of this handbook. However, there shall be no copyright restrictions over the use or replication of the whole or parts of this handbook. This is an approach for utilization by the interested parties and is entirely in the public domain. However, no changes shall be made to the handbook and reprinted thus without prior permission of MOLGC.

Version dated: June 2009

Pictures provided by: The Age Multimedia Publishers

Design/Layout by: The Age Multimedia Publishers

Printed by:



Publisher's contact details, Maseru: Ministry of Local Government, P.O. Box 686, Maseru 100, Lesotho Tel.: +266 22 325331 Fax: +266 22 311269

> Contact details, Mohale's Hoek: District Council, P.O. Box 32, Mohale's Hoek, Lesotho Tel.: +266 22 785 338/9

MOHALE'S
HOEK
DISTRICT COUNCIL
2009

CONTENTS

Acro	onyms	4
Moh	ale's Hoek District Map	5
Intro	oduction	6
Back	ground to Local Government in Lesotho	7
Meth	hodology	8
1.	Profile of Community Councils	9
2.	Social Indicators	10
3.	Gender Aspects	11
4.	Agriculture	12
5.	Trade and Commerce	13
6.	Health	14
7.	HIV & AIDS	15
8.	Education	16
9.	Water	17
10.	Roads	18
11.	Energy	19
12.	Communication	20
13.	Security	21
14.	Environment	22
15. C	Community Council Fact Sheets.	124 - 129
16. C	Community Council Administration Profile.	130
17. L	List of District Council Members	130



ACRONYMS



AIDS – Acquired Immuno Deficiency Syndrome

B&B – Bed and Breakfast

CC – Community Council

DC – District Council

DCS – District Council Secretary

ED – Electoral Division = Local Government Constituency

GTZ – German Technical Cooperation

HIV – Human Immuno-deficiency Virus

IEC – Independent Electoral Commission

KM – Kilometre

MOLGC – Ministry of Local Government and Chieftainship

NGO – Non Governmental Organisation

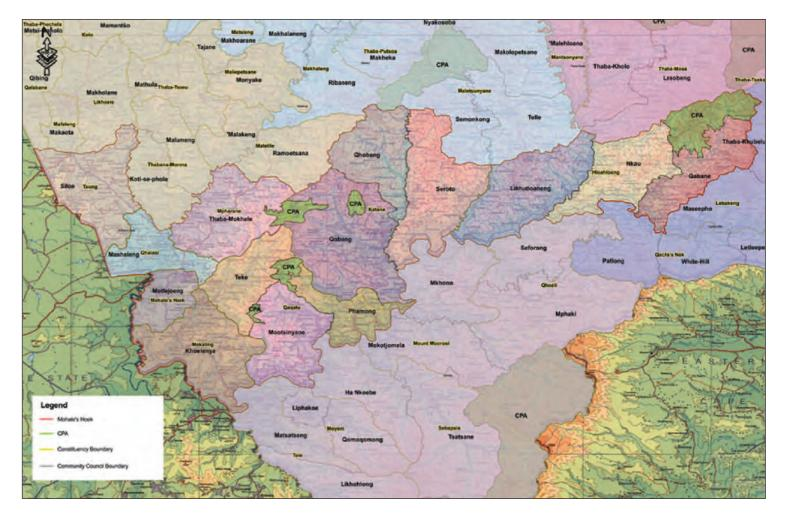
STD – Sexually Transmitted Diseases

TB – Tuberculosis

VCT – Voluntary Counselling and Testing

WASA – Water and Sewage Authority

DISTRICT MAP



Mohale's Hoek District


Constituencies & Community Councils

Ministry of Local Government and Chieftainship,

Department of Lands, Surveys

and Physical Planning

INTRODUCTION

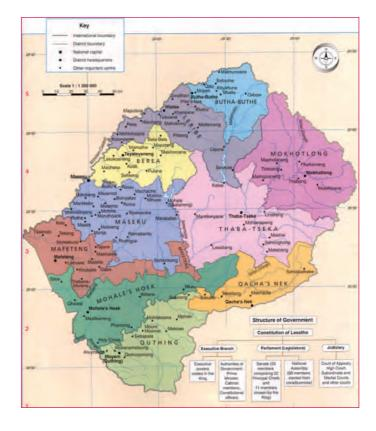


The Local Government District Information Handbook for Mohale's Hoek provides essential data on the socio-economic aspects of the District, disaggregated Council wise. The broad objective of this database is to assist Local Government, Government Ministries, NGOs, community groups, individuals and others to understand the socio-economic status and profile of each of the Community Councils so that they can partner better with the Local Government. This information is provided to facilitate informed decision making at District and Community Council level while at the same time informing the national Local Government database, at a subsequent stage. We hope that this Handbook will become a reference information book for all information pertaining to Local Government in this district.

The information is presented in the form of tables providing statistical and descriptive information of the Councils. These include data on the general profile of the Councils, social indicators, gender issues, and information about selected sectors, namely, agriculture, trade, health, HIV & AIDS, education, water, roads, communication, energy, environment etc.

LOCAL GOVERNMENT

The local government elections, held for the first time in Lesotho in 2005, led to the establishment of 128 Community Councils, 10 District Councils and the Maseru Municipal Council with about 1508 Councillors. Each Council has indirectly elected Chairpersons and Vice Chairpersons as well as a number of Standing Committees for specific purposes. The process of Administrative deconcentration and integration at the District level is coordinated by the District Administrator who represents the interests of Central Government in the district. The process of political and service decentralisation is being managed on a day to day level by the District Council Secretary. Each District and Community Council has a Local Government Service staff compliment to assist in the operations of the councils. A number of staff from about nine Line Ministries, who perform functions that have been decentralised to Local Government, is assigned to work under a designated Council



METHODOLOGY

The process of development of this Handbook has been coordinated and supervised by Department of Planning, Ministry of Local Government and Chieftainship (MOLGC). The following data collectors were engaged and worked under the supervision of Community Council Secretaries (CCSs) to collect data: Teboho Toai, Leoatle Hlabana, Fooso Kesi, Motsieleli Mafatlane, Liteboho Mahula, Thabo Matela and Rethabile Seleoane. Engagement of Data collectors and technical design of the process was supported by German Technical Cooperation GTZ. This information was collected using a CC Fact Sheet (Annex 1) whose respondents were the councilors and their support staff. A detailed or intensive household survey was not employed. This is a first attempt at collating key information trends aggregated as per CC boundaries. This information will be revised through updating, and subsequently validated against other secondary data sources, especially from the concerned sectors at the district level \square



COUNCIL PROFILE

CC-names and codes	Population	% of district population	Males	Females	Total no. of deaths in the last year	Total no. of births in the last year	Community Council in area in km ²	No. of EDs	No. of villages	Averag Population per Villag
						,				
Siloe F01	18261	10.5	9295	8966	126	262.96	262.96	11	64	285
Mashaleng F02	21869	12.6	10658	11211	253	146.25	146.25	10	62	350
Motlejoeng F03	25096	14.4	11839	13257	325.00	109.93	109.93	11	34	738
Khoelenya F04	22424	12.9	10873	11551	136	297.97	297.97	11	162	138
Teke F05	5403	3.1	2722	2681	145	174.32	174.32	9	54	100
Mootsinyane F06	9995	5.8	4743	5252	199	183.16	183.16	11	72	139
Phamong F07	8402	4.8	4113	4289	137	142.45	142.45	9	61	138
Thaba Mokhele F08	18135	10.4	8851	9284	250	267.33	267.33	11	94	193
Qobong F09	9324	5.4	4747	4577	111	205.57	205.57	11	83	11:
Qhobeng F10	3083	1.8	1604	1479	25	211.13	211.13	9	62	50
Seroto F11	7836	4.5	3950	3886	38	313.84	313.84	11	90	8
Lilkhutloaneng F12	7937	4.6	3945	3992	189	304.32	304.32	9	78	10
Nkau F13	9092	5.2	4462	4630	241	226.68	226.68	11	79	11
Qabane F14	6924	4.0	3457	3467	115	198.69	198.69	11	73	9
Total	173781	100	85259	88522	2290	3044.6	3044.6	145	1068	16

SOCIAL INDICATORS

2. Social Indicators CC-names and codes No. of Everage No of women % of women No of child- % of childheaded households households households orphans orphans orphans ing food aid food aid Siloe F01 5.0 1373 133 4.3 5.0 1611 45.1 267 7.5 215 509 Mashaleng F02 6502 7.0 1393 1018 Motlejoeng F03 1720 26.5 746 11.5 1637 8.0 1902 27.1 461 6.6 800 1216 857 Khoelenya F04 0.21 Teke F05 1613 5.0 275 17.0 65 4.0 171 218 97 1.80 2268 10 1710 1681 385 285 Mootsinyane F06 1925 5.0 60.7 250 580 408 42 Phamong F07 1168 247 12.8 0.50 Thaba Mokhele F08 4.0 1522 35.0 85 2.0 0.51 Qobong F09 623 180 193 420 297 349 7.0 324 30.4 37 113 128 Qhobeng F10 3.5 2.98 Seroto F11 3119 6.0 389 12.5 210 582 1437 3.0 18.34 8.0 561 258 857 Lilkhutloaneng F12 2414 23.2 344 14.3 601 0.00 Nkau F13 148 6.9 203 407 252 Qabane F14 1878 4.0 652 34.7 15 131 610 313 0.16 43540 4.0 14689 3189 7174 6622 2453 Total

GENDER ASPECTS

CC-names and codes	Male/Female ratio of population	Male/Female ratio of councillors	Number of women headed households	% of wome headed household
Siloe F01	1.04	0.38	0.38	0.3
Mashaleng F02	0.95	1.00	1.00	1.0
Motlejoeng F03	0.89	1.60	1.60	1.6
Khoelenya F04	0.94	0.83	0.83	0.0
Teke F05	1.02	2.00	2.00	2.0
Mootsinyane F06	0.90			
Phamong F07	0.96	0.50	0.50	0.5
Thaba Mokhele F08	0.95	0.57	0.57	0.5
Qobong F09	1.04			
Qhobeng F10	1.08	0.60	0.60	0.6
Seroto F11	1.02	1.75	1.75	1.7
Lilkhutloaneng F12	0.99	0.80	0.80	0.8
Nkau F13	0.96	1.20	1.20	1.2
Qabane F14	1.00	0.83	0.83	3.0
Total	0.96	0.85	0.85	0.8

WATER

CC-names and codes	No. of households with agriculture plots	Average size of the agricultural plots (ha)	Government service providers	NGOs as service providers
Siloe F01	1078	2.25 acres	Ministry of Agriculture & Food Security	World Vision
			and Ministry of Forestry & Land Reclamation	
Mashaleng F02	3575	1.21	Ministry of Agriculture & Food Security and SANRemp	World Vision, FAO and CRS
Motlejoeng F03	2324	3	Ministry of Agriculture & Food Security	World Vision, TEBA, UNICER
Khoelenya F04	4039	10	Ministry of Agriculture & Food Security	World Vision and SANReMI
Teke F05	3458		Ministry of Agriculture & Food Security and	World Visio
			Ministry of Forestry & Land Reclamation	
Mootsinyane F06	2461	12	Ministry of Agriculture & Food Security	Serumula and Mov
Phamong F07	3507	4.3	Ministry of Agriculture & Food Security	Serumula, Machobane, Rural Self-hel
			and Ministry of Forestry & Land Reclamation	Development Association, Min
Thaba Mokhele F08	6288	1.21	Ministry of Agriculture & Food Security and	CARE, TEBA, UNICEF, Red Cross
			Ministry of Forestry & Land Reclamation	World Vision, Caritu
Qobong F09	1881	2.1 acres	Ministry of Agriculture and Food Security	Serumula and MOV
Qhobeng F10	1806		Ministry of Agriculture & Food Security	Non
Seroto F11	2618		and Ministry of Forestry & Land Reclamation	Serumula and MOV
Lilkhutloaneng F12	2019		Ministry of Agriculture & Food Security	non
Nkau F13	1390		Ministry of Agriculture & Food Security and SANRemp	SMARDT,Serumula and MOV
Qabane F14	1699		Ministry of Agriculture & Food Security	SMARD.

CC-names and codes	No. of households with access to piped water	No. of well/water points	Average time taken or distance to the nearest portable water point	What kind of water supply projects are under implementation or planned? Where?	No. of villages with existing water systems
Siloe F01	1165	132	15 min	Installing new water taps and extending groundwater pipes	24
Mashaleng F02	805	77	1 hr	Building of water systems to assist in protection of available	44
				sources of water in Liphiring F0208, connections of WASA taps in	
				Qalakheng F0210	
Motlejoeng F03	2227	210	17min	Planned installlation of public stand pipes	31
Khoelenya F04	3507	148	1 hr	Installing piped water systems	57
Teke F05	515	76	10 km	Provision and extension of clean water supply to the entire council	4
Mootsinyane F06	360	60	34 min	Piped Water Systems	56
Phamong F07	1788	60	5 min	Extension of water system in Phamong F 07/05	190
Thaba Mokhele F08	3730	96	15 min	Repair of water pipes	80
Qobong F09	347	138	1 hr	Installation of water pipes at Nthamae and Tau villages	62
Qhobeng F10	73	13	15 km	Installation of water pipes	5
Seroto F11	1047	99	1.5 hr	Installation of piped water systems	10
Lilkhutloaneng F12	177	13	45 min	Piped water supply	5
Nkau F13	2141	67	5 min	None	79
Qabane F14	118	238	10 min	New water taps at Letumonyane,addition	43
				of water taps in some villages	

TRADE & INDUSTRY

HEALTH SERVICES

CC-names and codes	No. of businesses and small entrepreneurs	Type of businesses and small entrepreneurs	Availability of bankir facility in the CC-are
Siloe F01	47	18 shops, 6 Bars, 3 selling	non
		of milk, 2 selling of chicken	
Mashaleng F02	General dealer-12, Shop/café-50, Supermarket-4 total is 79	General dealer, shop/café, supermarket	nor
	98 registered businesses	General dealers, cafés, hardwares, hotels,	Nedbank, Std Bank, TEB
		lodges, bars, supermarkets, catering services,	JP Finance, LNI
		security services, taxis, doctors etc.	Kente cash loa
Motlejoeng F03	63	1 supermarket and 62 shops	no
Khoelenya F04	16	Café's, tarvens, public transport	no
Teke F05	Cafes-30 Supermaket-1	Café, Supermarket and Public-Transport	no
Mootsinyane F06	20	Café, Mini Supermarket General Dealer,	no
Phamong F07	61	Public Bar, Supermarket, Public Transport	no
Thaba Mokhele F08	Café-17 Supermaket-1, Mill-5, Resturant-1	Café, Supermarket, Resturant,	no
		Public-Transport,	
Qobong F09	9	Mills, tarvens, cafe, taxis	no
Qhobeng F10			
Seroto F11	8	shops	no
Lilkhutloaneng F12	1 supermarket 62 small shops	2 supermarket 62 small shops	no
Nkau F13	Shop/café-34, Lucky7-1=35	shop/café	noi
Qabane F14	18	Shops	noi

CC-names and codes	Government Health Centres	Health services by NGOs and private providers	Average time required to reach the nearest health centre	3 most prevalent diseases	No. of households with toilets	% househol with toile
Siloe F01	Mokotane, Tlokotsing, Mohalinyane	Mofumahali oa Rosari Health Centre	6 hours	TB, HIV/AIDS, sugar diabities	515	16
Mashaleng F02	Liphiring Health Centre	Ts'epo Health Centre	1 hour 30 min.	TB, HIV/AIDS, High blood pressure	2062	57
Motlejoeng F03	Ntsekhe Hospital	Dr. Makhube, Dr. Moshoeshoe	1 hour	TB, HIV/AIDS, diabetes	5091	78
Khoelenya F04	N/A	Morifi Clinic and Holy Cross Health Centre	1 hour	TB, HIV/AIDS and shingles	0	(
Teke F05	Mootsinyana Clinic	None	2 hours	TB, Highblood pressure, HIV/AIDS	23	
Mootsinyane F06 Phamong F07	Lithipeng Health Clinic Phamong Health Centre	Holy Cross Health Clinic	2 hours 7hrs	HIV/AIDS, TB and Diarrhea	273	1
Thaba Mokhele F08	Mpharane Health Centre	None	1 hour	STIs, Stomach aches, Diarrhoea	84	
Qobong F09	Nohana Clinic Ketane, Mobile Doctors and Mobile Clinic	None	3 hours	letsollo, HIV/AIDS, STI's	410	
Qhobeng F10	Nohana Clinic Ketane, Mobile Doctors and mobile clinic	None None	12 hours	HIV/AIDS, TB and Diarrhea	97	
Seroto F11	None	Serumula	2.5 hours	HIV/AIDS, TB and Diarrhea	4	
Lilkhutloaneng F12	None	None	24 hours	HIV/AIDS, TB and Diarrhea	0	
Nkau F13	Hloahloeng Health Centre	None	7 hours	HIV/AIDS, TB and Diarrhea	4	
Qabane F14	None	Tebellong hospital	12 hours	HIV/AIDS, TB and Diarrhea	29	

HIV & AIDS

8. HIV & AIDS CC-names and codes Readiness to Levels of No. of HIV & AIDS No. of people undergo VCT dependent on home support groups getting results based care Siloe F01 High 60 Low 95 Mashaleng F02 High High 10 58 Motlejoeng F03 324 High High Khoelenya F04 208 43 Low Low Teke F05 Medium Medium 176 Mootsinyane F06 227 40 Medium Medium 25 Phamong F07 High High 30 46 Thaba Mokhele F08 High High 88 2 Qobong F09 Medium Medium Qhobeng F10 7 High High 75 61 Seroto F11 High High 324 327 9 Lilkhutloaneng F12 Low Low High 11 Nkau F13 High Qabane F14 26 Low High 50

EDUCATION

CC-names and codes	No. of	No. of	No. of	Average no. o	of years of scho	ols attendance		Name of		No. of initia
	primary	secondary schools	high schools	Primary	Secondary	High school	training schools	other training schools	initiation schools	2007 - 20
Siloe F01	26	2	4	9	4	3	None	None	702	
Mashaleng F02	11	2	1	7	3	2	1	Taung Training Skills Center (Liphiring)	7	3
Motlejoeng F03	13	0	5	7	4	3	4	St.Elizabeth Training Institute Ntlafatso Training Institute Mohale's Hoek Farmers training centre (FTC)	13	4
Khoelenya F04	16	2	0	7	3	5	None	None	7	3
Teke F05	8	0	0	9	4	5	1	Shoe making Society	18	9
Mootsinyane F06	10	0	0	7	4	6	None	None	14	3
Phamong F07	8	0	1	7	3	5	None	None	2	•
Thaba Mokhele F08	16	1	1	7	3	5	None	None	15	7
Qobong F09	10	5	0	7	3	7	None	None	6	3
Qhobeng F10	11	0	0	9	0	7	None	None	11	2
Seroto F11	14	0	0	7	3	5	None	None	11	3
Lilkhutloaneng F12	16	11	1	9	4	10	None	None	9	2
Nkau F13	11	1	0	7	3	6	None	None	8	2
Qabane F14	10	2	0	9	5	6	None	None	8	2

ROADS

CC-names and codes	No. of villages without road access	Roads projects under implementation	Names and Lengths (km) of existing roads maintained by DR
Siloe F01	23	Sephapo-Mokotoko, Liphakoaneng-Malimong,	Gravel roads:Takalatsa-Matsie, Moeletsi-PaulVI
		Takalatsa-Khitšane, Moeletsi-Paul IV	Takalatsa-Mohalinyane, Tsoloane-Khitšane
			Montšo-Sephapo, Mokotane-Thaba-tšoana
			Earth roads: Matsie-Siloe, Mohalinyane-Siloe, Siloe-Tilane
			Siloe-Qhoqoane, Mampao-Lehloaneng, Montšo-Mphatso
Mashaleng F02	50	Maintanance of a road Takalatsa-Liphiring 25 km	Mahase-Ntikoane 10 km, Matsatse-Qhalasi 5 km
			Takalatsa-Liphiring via Thekiso 25 km, Maqhena-St Patricks 6 km
			Maphohloane-Tšepo 3 km, Qalakheng-Bulu-Bulu 10 kr
Motlejoeng F03	14	Maintenance of Maphakela road	Maphakela Road 12 km, Ha Sechele road 7 km
			Mesitsaneng to Mokhosi 15 kr
Khoelenya F04	51		Main road 4 km, Braakfontein to Thetso 5 km, Setotoma 4 km
			Bereng Matsoho to Angoulasi, Meriting to Makoanyane 4 kr
Teke F05	50	None	Mesitsaneng to Ha Monehela 38 kr
Mootsinyane F06	18	None	Matolong to Ha-Tabaliatile 32 kg
Phamong F07	30	Gravel road from Makhabane to Taba-li-atile	Seaka to Phamong road 50 Kr
Thaba Mokhele F08	39	Gravel road from Senekane to Soere	Qalakheng to Mpharane road 34 Kr
Qobong F09	32	None	Seaka to Ketane Gravel Main Roa
Qhobeng F10	58	Nthamae-Tau Road	Phamong to Rantoetsi 162 kr
Seroto F11	37		
Lilkhutloaneng F12	74	Mokopung -Topa	Mokopung-Topa 42 kr
Nkau F13	66	Construction of a bridge that connects	Lehonyeling-Kajang 25 kr
		Hloahloeng and Seforong	
Qabane F14	68	Setofolo-Khamakhamane	Setofole-Khamakhaane 8.7 kr

ENERGY

CC-names and codes	No. of households with electricity connection	No. of households using solar energy	No. of households using solar cookers and dryers	Main source of energ for the household
Siloe F01	4	215	0	Wood, Paraffin, Ga
Mashaleng F02	415	104	25	Wood, Cow dung, Parraffin, Gas, Electricit
Motlejoeng F03	2594	198	46	Wood, Paraffin, Gas, Electricit
Khoelenya F04	56	213	0	Woo
Teke F05	0	37	0	Firewood, Cowdung, Paraffin, Ga
Mootsinyane F06	0	0	0	Firewoo
Phamong F07	30	0	0	Firewood, Cowdung, Paraff
Thaba Mokhele F08	39	0	0	Firewood, Cowdung, Paraff
Qobong F09	0	0	0	Woo
Qhobeng F10	0	54	0	Firewood, Cowdung, Paraffin, Ga
Seroto F11	0	93	0	Woo
Lilkhutloaneng F12	0	11	0	Wood, Cowdur
Nkau F13	0	0	0	Wood, Cowdung, Parraffin, Ga
Qabane F14	0	132	0	Wood, Cowdur
Total	3138	1057	71	

SECURITY SERVICES

CC-names and codes	No. of villages with telephone landline available	No. of villages with cellphone reception	No. of villages with local radio reception	No. of villages with TV receltion	No. of villages with postal mail service:
Siloe F01	0	39	48	9	1
Mashaleng F02	7	62	62	7	
Motlejoeng F03	36	36	36	36	Nor
Khoelenya F04	0	145	89	0	3
eke F05	0	0	54	0	
Mootsinyane F06	0	39	80	1	
Phamong F07	0	40	60	0	7
haba Mokhele F08	0	74	94	0	
Qobong F09	0	6	76	0	1
Qhobeng F10	0	0	62	0	
Seroto F11	0	0	37	0	
ilkhutloaneng F12	0	21	85	0	
lkau F13	0	0	79	0	
Qabane F14	0	3	71	0	

CC-names and codes	No. of security service p	roviders	No. of crime prevention committees	Commonly reported crimes	Average distance to the nearest	
	Government (police) Private		in the Council area	reported crimes	police post (km)	
Siloe F01	Sephapo Police Station	0	24	Stock theft, rape, fights	19	
Mashaleng F02	Mpharane Police Post	0	62	Common assault, house breaking,	18	
				Sexual abuse		
Motlejoeng F03	M/Hoek Police Station	2	133	Sexual offence, house breaking, fights	2	
Khoelenya F04	M/Hoek Police Station	0	67	Rape, theft and fights	20	
Teke F05		0	22	Stock theft, assault	50	
Mootsinyane F06	Phamong Police Station	0	12	Violence/fights and stock theft	50	
	and Mohale's Hoek					
Phamong F07	Phamong Police Post	0	36	Common assault, house breaking,	23	
				sexual abuse, theft		
Thaba Mokhele F08	Mpharane Police Post	0	62	Common assault, house breaking,	18	
				sexual abuse		
Qobong F09	Ketane Police Station	0	17	Violence/fights and stock theft	138	
Qhobeng F10	0	0	35	Witchcraft, stock theft, rape	37	
Seroto F11	0	1	84	Mugging, abuse, theft and fights	16	
Lilkhutloaneng F12	0	0	9	Sexual offence, house breaking,	150	
				fights, stock theft		
Nkau F13	0	0	11	Assault, rape, stock theft	n/a	
Qabane F14	0	0	23	Stock theft, fights	12	

ENVIRONMENT

CC-names and codes	Names of endangered species		Places of interest	Causes of soil erosion	Types of environment projects planner	
and codes	Flora	Fauna			and ongoin	
Siloe F01	cheche, koelitsana,	rabbits,	Salang dam, Maphiri cave,	topology,	platation of tree	
	mofifi, moretele, bokhoe, mohlomo,	rock rabbit,	Letsoapong cave, Korolo cave,	heavy rains,	plantation of gra	
	khoara, selepehloenya, mositse,	thlolo, buck	Phatlane cave,	winds, draught	preventation of dong	
	ts'inabelo, sehalahala, lekhapu,		Tlokotsing cave, 'Makhosu		building of da	
	phonyoka, khomo-ea-balisa, moseha					
Mashaleng F02	hloenya, khoara, poho-ts'ehla,	pela, letsa,	M'amatsoele, qalong ea khuiting,	over grazing,	Ongoing: tree planti	
	labatheke, mositsane, phonyoka,	tlholo, m'utla,	cave of Ha Mahase, Letsatseng la	heavy rain storms,	building of availa	
	phooa, ts'upane, khapumpu,	kokolofitoe	Likhutloaneng, Tsotsore, Boer cavesat	poor farming	sources of water	
	khomo ea balisa,		liphiring, cave of Seqhokeng, Bushmen	techniques	preservation purpos	
	moretele o mofubelu		caves and graves, Boer graves		building of donga	
					combat soil eros	
Motlejoeng F03	hloenya, mathethebane,	rabbits,	Motlejoeng (cave)	burning of grass,	tree plantati	
	sehloko, phate ea ngaka	rock daisse		overgrazing, severe	rehabilitatio	
				rainfall, ploughing	dongas, mantlo	
				in wrong direction		
Khoelenya F04	traditional medicine,	rabbits, pela,	Morifi, Letsoapong la Ramoipone,	overgrazing and	tree planti	
	kharetsoana, mohlomo, qokoa,	tlohlo, letsa,	Letsoapong la sekolong, Ha Motoe	heavy rains	gully rehabilitat	
	mohloare, mofifi, poone ea tsoene,	jackal,	(Bushman pass)			
	khoara, mositsane, letapisa,	porcupine,				
	khomo ea balisa, setjoetlane	mochalla				
Teke F05	hloenya, khretsana, leshoma,	lipela,	Sankoase Lekhohlong	burning of grass,	building dong	
	maleleka, khomo ea balisa, khoara,	'mutlanyane,		overgrazing, severe	planting of tre	
	poho ts'ehla, kuena	ts'oene,		rainfall, ploughing in	gully rehabilita	
		khatla, tlholo		wrong direction, animals		
				using the same route		

ENVIRONMENT

CC-names and codes	Names of endangered species		Places of interest	Causes of soil erosion	Types of environmen projects plann	
and oodes	Flora	Fauna			and ongoi	
Mootsinyane F06	hloenya, sehloko,	'mutla, lipela,	Bushmen rock art	burning of	Tree Plantation	
	'moli, sefothafotha, poho-tsehla,	lithlolo, litsoene,	and their caves	grazelands	rehabilitation of dong	
	kuena, lekhala, khomo ea balisa	linoha, matsa,				
		phokojoe.				
Phamong F07	hloenya, moli, sehloko,	springbok	none	overgrazing and	tree plantati	
	khomo-ea-balisa,			heavy rains.	rehabilita	
	khampumpu, lesoko,				of dong	
	phonyoka, hlokoana-la-tsela					
Thaba Mokhele F08	phefo, moli, hloenya,	none	none		tree planting	
	poone-ea-litsoene, sehloko,				grass plantat	
	sehala-hala-sa-matlaka,					
	khomo-ea-balisa					
Qobong F09	hloenya, sehloko, 'moli,	mutla, matsa,	Bushmen art and	overgrazing	Existing: Tree Plantin	
	Sefothafotha, poho-tsehla, kuena,	thlolo, lipela,	caves, Tsullung Ha Bosiu	and heavy rains	Khubetsoana Sekolong, Ha Mas	
	lekhala, khomo ea balisa	mochalla			Ha Rampoti and Ha Sep	
					Planned: Irrigation Project	
					Ha Nthamaha, Kotsoa	
					Ralekhoasa, Teleki and Khoji	
					and Joint crop grow	
Qhobeng F10	liremo, mohlomo,	matsa, lits'oene,	Mokhoabo Khohlong Ha Letsie,	burning of public	Tree planting, gully rehabilita	
	qokoa, lekhala kharetsana	phokojoe, 'mutla	Lekhala kharetsana Ha Oetsi,	lands, overgrazing,	tree plantation, rehabilita	
			Lihlohong Waterfall Ha Nthamaha	topology	of dong	

ENVIRONMENT

CC-names and codes	Names of end	angered species	Places of interest Causes of soil erosion			
and codes	Flora Fa			Soil erosion	and ongoin	
Seroto F11	traditional medicine, khoara,	Meutloanyana,	Litsoeneng,	Overgrazing	tree planting	
	boleba, kharetsoana, khomo ea	porcupine, matsa,	lehaha la hloahloa, lehaha la	and heavy rains	gully rehabilitation	
	balisa, sesepa sa linooa	pela, tlohlo,	Qhaba, phororo ea Ketane			
		mochalla				
Likhutloaneng F12	hloenya, mohalalitoe,	rabbit, rock rabbit,	Khalong la Baroa, Thaba-Ntšo	Burning of public	tree plantatio	
	khapumpu, aloe,	jackal, springbok	caves, Matea-Nyetseng	lands, overgrazing,	rehabilitation of donga	
	mathethebane			topology		
Nkau F13	hloenya, moli, sehloko,	lipela, phokoje,	none	overgrazing,	tree plantir	
	moli, khomo ea balisa,	tlholo, matsa,		heavy rainfalls,		
	khoara, lesoko, khoara.	mutla		burning of grass,		
				using one path		
Qabane F14	cheche, koelitsana, mofifi,	rabbits,	Khama, Baroeng, Sethunyeng,	topology, heavy	platation of tree	
	moretele, bokhoe, mohlomo,	rock rabbit,	Thaba-Tseka, Mamphela,	rains,winds	plantation of gras	
	khoara, selepehloenya,	thlolo, buck, fog,	sekheni, Mokopokopo,		preventation of donga	
	mositse,tsinabelo, sehalahala,	lelora, rapeisi	Sekhejane, Seketsing,		building of stri	
	lekhapu, phonyoka,		Lejoaneng,			
	khomo-ea-balisa, moseha		Thaba-Khubelu (all caves)			
			and Khomong rock			

Mohale's Hoek District Council Information Handbook 2009

SILOE F01 | FACT SHEET

SILOE F01

	Population:		
1.	Total population of the Community Council (CC)	16430	
2.	Male population in the CC-area	6642	
3.	Female population in the CC-area	9788	
4.	Youth population in the CC area (between 15 and 35 years)	Male: 3564	
		Female: 4501	
5.	Average population per village in the CC-area	257	
6.	No. of births in the last year in the CC-area	90	
7.	No. of 5+ deaths in the last year in the CC-area	126	
8.	Under 5 deaths in the last year in the CC-area	41	

	CC Profile:	
9.	No. of Electoral Divisions (EDs) in the CC-area	23
10.	No. of villages in the CC-area	64
11.	Names of villages in the CC area	Qoqoane, Chabeli, Kekeleng, Phuti, Mohohlo, Siloe, Raselepe,
		Moletsane, 'Moko, Salemone, Popolosi, Ntilane, Matšoareng,
		Rantsie, Mahlehle, Pii, Monyake, Tsoloane, Maralleng, Mosehlana
		Ramonate, Majoale, Majakang, Salang, Matsie, Leribe, Thobong,
		Linareng, Mokhethi, Koloti, Khutsong, Raubi, Seabo, Molatoli,
		Tlokotsing, Maru-matšo, Thabaneng, Tsienyane, Thotaneng,
		Moreneng, Mokhethi, Makotoko, Lehloaneng, Motšoanyane,
		Mokoarane, Mahoete, Khorola, Mokhothu, Thabaneng,
		Khojane, Sephapo, Moeketse, Teheli, Serabele, Mokotane,
		Maseli, Phuthing, Mokausi, Montšo, Mohapeloa, Pontšeng,
		Qalike, Mokhele, Raboko, Thella, Pitsi, Pontšeng
12.	Estimated distance of CC centre from district town (in km and travel time)	38km
13.	Total area of community council (km²)	??

	Social indicators:	
14.	Total No. of households in the CC area	3106
15.	Average number of persons per household in the CC area	5
	(Average household size)	
16.	No. of women headed households in the CC area	1373
17.	No. of child headed households in the CC area	133
18.	No. of orphans in the CC area:	1368
	a) Paternal orphans	618
	b) Maternal orphans	367
	c) Double orphans	346
19.	No. of vulnerable children in the CC area	228
20.	No. of boys not attending school in the CC area (below 18 years of age)	217
21.	No of girls not attending school in the CC area (below 18 years of age)	83
22.	No. of persons with disabilities in the CC area.	160
	Specify the forms of disabilities	

	Socio-economic indicators:	
23.	No. of persons receiving food aid in the CC area.	0
24.	No. of households with the following expenditures (Maloti per year)	0 – 500:
	in the CC area:	501 – 1000:
		Above 1000:
25.	Sources of income and the number of concerned households in the CC area	Trade:
		Formal employment:
		Farming:
26.	No. of people generating incomes from other sources in the CC area. Specify	
27.	Names and types of associations within the CC area	Bataung Burial Society • Itjareng bataung • Boiteko • Linare
		Liphamola • Majantja • Phahamang • Poloko
		Project on pig farming Project on chicken farming
		Loan Sharks
Sourc	e: Councilors	

SILOE F01 | FACT SHEET

	Gender:		
28.	No. of female councilors in the CC area	8	
29.	No. of male councilors in the CC area	3	
30.	No. of CC staff. (Attach list and specify job titles)	6	Source: CSS

31.	Number of households with agricultural plots in the CC area.	1699
32.	Average plot sizes in hectares (ha) in the CC area.	
33.	No. of households having Land Titles (e.g. Form C lease) in the CC area.	1737
34.	Three main crops produced in the CC area.	Maize • Sorghum • Beans
35.	Three main livestock herded in the CC area.	Cattle
36.	Size of public land (hectares of range land) within the CC area.	
37.	List the agricultural services providers available in the CC area	Government: Department of Agriculture
	(government and NGO's:)?	NGOs: World Vision
38.	What kind of agricultural projects are planned or under	Planned: Block Farming
	implementation in the CC area?	Under implementation: Block Farming

	Health sector:	
39.	Three most prevalent diseases in the CC area	T.B • HIV/AIDS • Sugar Tuberculosis
40.	Names of health centres in the CC area	Government: • Mokotane Clinic • Tlokotsing
		Mohalinyane Health Center
		NGOs: • Mofumahali oa Rosari
41.	Longest and shortest distance to nearest Health centre (in hours or km)	6hrs
42.	Names of villages whose access to health facilities is worst.	Tsoloane, Salemone, Popolosi, 'Moko, Moletsane, Matsoareng,
	No. of people affected	Rantsie, Raselepe, Rathulo, Ntilane, Chabeli, Kekeleng, Phuthi,
		Mohohlo, Qhoqoane, Qalike, Mokhele, Raboko, Thella, Pitsi,
		Pontseng, Linareng, Mokhethi, Koloti, Khutsong, Raubi, Seabo,
		Molatoli, Qalike, Mokhele, Raboko, Thella, Pitsi, Pontšeng,
		Lehloaneng, Malimong, Makotoko, Motšoanyane, Mohapeloa, Tiheli
43.	Readiness of undergoing VCT (Voluntary Counseling and Testing)	• High • Medium*** • Low
44.	in the CC-area.	
	Level of interest to get the results of the test in the CC area	· High · Medium*** · Low
	(Tick the appropriate situation).	
45.	No. of people dependent on home based care in the CC area.	95
46.	No. of HIV and AIDS support groups in the CC area	60
47.	No. of households with toilets in the CC area	Water Systems: 2 • VIP: 245 • Other types: 268

SILOE F01 | FACT SHEET

8.	Number of Primary Schools in the CC area	• Government: 9 • NGOs (e.g. churches): 17
		Private and individually owned: 0
19.	Number of Secondary Schools in the CC area	• Government: 2 • NGOs (e.g. churches): 0
		Private and individually owned: 0
50.	Number of High Schools in the CC area	• Government: 0 • NGOs (e.g. churches): 4
		Private and individually owned: 0
51.	Estimated years of school attendance (not official years)in the CC area:	
	a) Primary School	9
	b) Secondary School	4
	c) High School	3
52.	No of school drop outs in the CC-area:	255 (year ???)
	c) Primary School	95
	d) Secondary School	27
	c) High School	-
53.	Names of farmers training centres (FTC's) in the CC area	-
54.	Names of other vocational training schools in the CC area.	7
	If available, specify type	
55.	No. of initiation schools in the CC area for the last year until present time	Males: 702
56.	No. of initiates in the CC area for the last year until present time	Females: 7

57.	Number of households with access to piped water in the	Public stand pipes: 148 Private: 20
	CC-area (within 150m):	• Hand pumps: 101
58.	Number of wells in the CC area.	• Permanent: 82 • Perennial: 50
59.	Number of dams in the CC area. Indicate whether they	• Communal: 50
	are natural or man-made.	• Individual: 232
60.	No. of villages with existing water systems in the CC area	24
61.	Longest and shortest distance to nearest potable water point	15
	(hours/kms) in the CC area.	
62.	Names of villages where supply of potable water is reliable and clean.	Monyake, Kekeleng, Phuthi, Siloe, Raselepe, 'Moko, Salemone,
	No. of households concerned	Popolosi, Ntilane, Matšoareng, Rantsie, Qalike, Mokhele, Raboko,
		Thella, Pontšeng, Mofubetsoana, Kamele, Malimong, Lehloaneng
63.	What kind of water supply projects are planned or under	Planned: • make new water taps
	implementation in the CC area?	addition of new water taps
		Under implementation: • addition of ground water
64.	Which institutions are in charge of water supply in the CC area?	Rural Water Supply
	Are they locally represented?	No

SILOE F01 | FACT SHEET

65.	Total kilometer of tarred roads (i.e. national roads) in the CC area	10 km+
66.	Names and lengths of existing roads maintained by DRR in the CC-area	Gravel: • Takalatsa-Matsie • Moeletsi-Paul VI
		Takalatsa-Mohalinyane
		Montšo-Sephapo
		Earth: • Matsie-Siloe • Mohalinyane-Siloe • Qhoqoane-Siloe
		Siloe-Tilane
		Montšo-Mphatšoane
67.	Longest and shortest distance (km) of villages to nearest "good" road.	0 - 20 km
68.	Names of villages without road access in the CC-area:	Salang, Thabong, Leribe, Habeli, Majoale, 'Moko, Popolosi,
	no. of households concerned	Moletsane (Hlapane), Mokhethi, Koloti, Seabo, Molatoli, Qalike,
		Raboko, Mokhele, Pontseng, Tiheli, Ra Phuthing, Moruntšo,
		Ntilane, Lehloaneng, Malimong, Liphakoaneng
69.	What kind of road projects are planned or under	Planned: • Montšo-Tiheli • Montšo-Sephapo
	implementation in the CC area?	• Mampho-Lehloaneng • Liphiring-Siloe • Siloe-Qhoqoane
		• Siloe-Ntilane • Chabeli-Qhoqoane • Mission-Matselabeli
		Phuthalichaba-Takalatsa
		• Pontšeng
		Under implementation: • Sephapo-Makotoko
70.	What are the transport infrastructure requirements in the CC area?	· Liphakoaneng-Malimong · Takalatsa-Khitšane · Moeletsi-PaulV
		• Roads*** • Boats • Air Strips
		Intermediate means of Transport:
		- Footbridges***
71.	Which Institutions are in charge of the Road Sector in the CC area?	- Walk-ways
	Are they locally represented?	Department of Rural Roads

	Energy sector:	
72.	Number of households with electricity connections in the CC area.	4
	(i.e. LEC connections)	
73.	Number of villages without electricity in the CC area.	43
74.	Number of households using solar energy in the CC-area	Solar power: 215 Solar cookers and dryers: 0
75.	Number of households using other energy sources in the CC area (specify)	16424
76.	Main sources of energy in the CC area	Wood, Paraffin
77.	Which institutions are in charge of the electricity sectors in the CC area?	Lesotho Electricity Corporation
	Are they locally represented?	
Source	e: Lesotho Electricity Corporation and Councilors	

78.	No. of villages with landline telephone in the CC area.	0	
	Specify number of households with connections		
79.	No. of villages with cell phone reception in the CC area	39	
80.	No. of villages with local TV reception in the CC area	9	
81.	No. of villages with local radio reception in the CC area	48	
82.	No. of villages with access to postal/mail services in the CC area	16	

	Trade and commerce sector:	
83.	Number of Businesses in the CC-area; specify type	47: • Shops • Selling of milk
		Selling of Chicken
84.	Do they have access to specific market for their products?	Yes. Only in their areas
85.	Are there any financial institutions (e.g. banks, insurances, credit unions, etc)	Yes. Post office in Pii F0103
86.	in the CC area? If yes, provide names and location.	
C	an Councilors	
Sour	ce: Councilors	

SILOE F01 | FACT SHEET

	Security sector:	
87.	Number of security service providers in the CC area	Government (Police): • Sephapo Police Station • Private: ?
88.	Number of Crime Prevention Committees in the CC area	2
89.	Names of villages least covered by security services in the CC area.	
90.	Common types of crime cases reported in the CC area	Stock Theft
91.	No. of stock stolen in the last year in the CC area	Cattle: 0 • Sheep: 37 • Goats: 4 • Horses: 0 • Donkeys: 4

92.	Names of rare, vulnerable and endangered species in the CC area	Flora (plants): hloenya, gobo, mathebane, cheche,
	3,	sehalahala, mofifi, lehlaka, mohlomo, qoqoa, khoara,
		khapumpu, tšupane, mabona
		Fauna (animals): hare, rock rabbit, tlholo, buck
93.	Names of areas of interest (that could be protected) within the council area	Salang dam, Maphiri cave, Letsoapong cave, Karolo cave, Phatla
		cave, Tlokotsing cave, 'Makhosu cave
94.	Names of villages that are facing severe soil erosion in the CC area.	Lehloaneng, Malimong, Moletsane, Tlokotsing, Serabele, Tiheli,
		Moseli, Phuthing, Mokausi, Montšo, Mohapeloa, Qalike, Mokhele,
		Raboko, Thella, Pitsi, Pontšeng, Mokoroane, Mahoete, Khorola,
		Mokhothu, Thabaneng, Khojane, Sephapo, Moeketse, Linareng,
		Mokhethi, Koloti, Khutsong, Raubi, Seabo, Molatoli, Chabeli,
		Kekeleng, Phuti, Mohohlo, Salang, Thabong, Leribe, Matsie,
		Raselepe, Moletsane, 'Moko, Salemone, Popolosi, Ntilane,
		Matšoareng, Rantsie, Ramonate, Majoale, Majakaneng
95.	What are the causes for this severe soil erosion in the CC area?	topology, draught, heavy rains, winds
96.	What are the projects existing, planned or under implementation for natural	Existing: • Plantation of trees • Plantation of grass
	resource management (e.g. tree planting, gully rehabilitation, rehabilitation of	Ongoing: • Plantation of trees • Sill drapin
	wetlands, soil erosion etc.) in the CC area	Planned: • Platation of trees • Plantation of trees
		Prevention of dongas Building of dams

MASHALENG F02

	Population:	
1.	Total population of the CC	17490
2.	Male population in the CC area	
3.	Female population in the CC area	
4.	Youth population in the CC area (between 15 and 35 years)	Male: 7247
		Female: 10243
5.	Average population per village in the CC area	298
6.	No. of births in the last year in the CC area	170
7.	No. of 5+ deaths in the last year in the CC area	221
8.	Under 5 deaths in the last year in the CC area	32
Sou	rce: CCS and Councilors	

	CC Profile:	
9.	No. of electoral divisions (EDs) in the CC area	10
10.	No. of villages in the CC-area	62
11.	Names of villages in the CC-area	Maqhena, Bolokoe, Mochekoane, Khasipe, Janki, Sefateng (Malebanye)
		Matsatseng, Majakaneng, Makhapetla, Old Hoek, Manyeleng,
		Hlokomelang, 'Matebang, Thoriso, Lehluibi, Matlapa-Masoeu
		(Ha Tšepo), Khitšane, Thabaneng, Ramoitoi, Lipeleng, Majapereng,
		Boikano, Pontšeng, Mokhethi, Letsoaing, Matebeleng, Panta,
		Maseteling, Mahase, Khohlong, Mopooane, Khohlong, motikoane,
		Khutong, Mohlanapeng, Moreneng (Qhalasi), Nama-o-Lule, Matsatseng
		Phahameng, Makhate, Lihojeng, Raphiri, Likhutloaneng, Makhineng,
		Lekhooe, Mokhesi, Mokhatla, Mabalane, Liphiring, Maphohloane,
		Molomo, Nchoba, Matebeleng, Thuhlo (Lekhoaba), Tšolo, Bulu-Bulu,
		Likueneng, Sekhutlong, Hapotsane, Qalakha 1, Qalakha 2
12.	Estimated distance of CC centre from district town (in km and travel time)	10 km (5 minutes)
3.	Total Area of Community council (km²)	146.25 km²

MASHALENG F02 | FACT SHEET

	Social indicators:	
14.	Total No. of households in the CC area	3575
15.	Average number of persons per household in the CC area	5
	(Average household size)	
16.	No. of women headed households in the CC area	1611
17.	No. of child headed households in the CC area	267
18.	No. of Orphans in the CC area:	798
	a) Paternal orphans	509
	b) Maternal orphans	320
	c) Double orphans	215
19.	No. of vulnerable children in the CC area	535
20.	No. of boys not attending school in the CC area (below 18 years of age)	320
21.	No of girls not attending school in the CC area (below 18 years of age)	289
22.	No. of persons with disabilities in the CC area.	261
	Specify the forms of disabilities	
Sourc	e: CCS and Councilors	

	Socio-economic indicators:	
23.	No. of persons receiving food aid in the CC area.	N/A
24.	No. of households with the following expenditures (Maloti per year)	0 – 500:
	in the CC-area:	501 – 1000: 45
		Above 1000: 110
25.	Sources of income and the number of concerned households in the CC area	Trade: 79
		Formal employment: no known
		Farming: 11180
26.	No. of people generating incomes from other sources in the CC area. Specify.	250
27.	Names and types of associations within the CC area	Support groups: Qhalasi Ratanang, Boitumelo, Falimehang, Sebetsang ka Lerato, Hekeng Malimo, Thusanang ka lerato, Ratanang Basotho, Kopano ke matla, Ntja-peli-hae hloloe ke sebata, Bolokanang Liponono, Malala-a-laotsoe, Thusanang ka lerato, Ikaheleng areka, 'Mamohau, Falimehang, Phuthanang Ma-five rand, Itekeng Basotho, Ikaheng, Thusanang, Thusanang Mahase, Tlou hae hloloe ke moroalo) Skills centres - Kopanyang matsoho Bataung) Orphanage or homes: 'Mantšase children's home)

	Gender:	
28.	No. of female councilors in the CC area	5
29.	No. of male councilors in the CC area	5
30.	No. of CC staff. (Attach list and specify job titles)	5 (Community council secretary, Accounts clerk,
		Office assistant, Messenger and Watch man)
Source	e: CCS	

31.	Number of households with agricultural plots in the CC area.	3575
32.	Average plot sizes in hectares (ha) in the CC area.	2.25 - 3.31 hacres
33.	No. of households having land titles (e.g. Form C lease) in the CC area.	3575
34.	Three main crops produced in the CC area.	• maize • sorghum • beans
35.	Three main livestock herded in the CC area.	• sheep • sattle • goats
36.	Size of public land (hectares of range land) within the CC area.	14386 hectares
37.	List the agricultural services providers available in the CC area	Government: D.A.O. / SanREMP NGOs: World Vision,
	(government and NGO's:)?	Christian Relief Service Source: Councilors
38.	What kind of agricultural projects are planned or under	Planned: none Under implementation: Tree plantation, Building
	implementation in the CC area?	walls to combat soil erosion in dongas around fields

■ MASHALENG F02 | FACT SHEET |

39.	Three most prevalent diseases in the CC area	Tuberculosis (T.B.) • HIV/AIDS • High Blood pressure*
40.	Names of health centres in the CC area	Government: none NGOs: Ts'epo Health Center,
		Liphiring Health Center
41.	Longest and shortest distance to nearest health centre (in hours or km)	15 minutes to 2 and half hours
42.	Names of villages whose access to health facilities is worst.	Maqhena, Bolokoe, Mochekoane, Khasipe, Janki, Sefateng (Malebanye),
	No. of people affected	Matsatseng, Majakaneng, Khitšane, Thabaneng, Ramoitoi, Lipeleng,
		Majapereng, Boikano, Pontšeng, Mokhethi, Letsoaing, Matebeleng, Panta,
		Maseteling, Mahase, Khohlong, Mopooane, Khohlong, Motikoane, Khutong
		Mohlanapeng, Moreneng (Qhalasi), Nama-o-Lule, Matsatseng, Phahamen
		Makhate, Lihojeng, Raphiri, Likhutloaneng, Makhineng, Lekhooe, Mokhesi
		Mokhatla, Maphohloane, Molomo, Nchoba, Matebeleng, Thuhlo (Lekhoaba
		Tšolo, Bulu-Bulu, Likueneng, Sekhutlong, Hapotsane, Qalakha 1, Qalakha
43.	Readiness of undergoing VCT (Voluntary Counseling and Testing)	• High*
	in the CC area.	
44.	Level of interest to get the results of the test in the CC area	• High*
	(Tick the appropriate situation).	
45.	No. of people dependent on home based care in the CC-area.	Not available
46.	No. of HIV and AIDS support groups in the CC area	10
47.	No. of households with toilets in the CC area	Water Systems: 20 • VIP: 1449 • Other types: 598

	Number of primary schools in the CC area	Government: 2 • NGOs (e.g. churches): 9 Private and individually owned: data not available
49.	Newton Constitution in the CO	Private and individually owned: data not available
49.	Newshard for any desired in the CO and	•
	Number of secondary schools in the CC area	• Government: 1 • NGOs (e.g. churches): 1
		Private and individually owned: data not available
50.	Number of high schools in the CC area	Government: N/A • NGOs (e.g. churches): 1
		Private and individually owned: data not available
51.	Estimated years of school attendance (not official years)in the CC area:	
	a) Primary School	Not available
	b) Secondary School	
	c) High School	
52.	No of school drop outs in the CC area:	
	c) Primary School	
	d) Secondary School	
	c) High School	
53.	Names of farmers training centres (FTC's) in the CC area	
54.	Names of other vocational training schools in the CC area.	Kopanyang Matsoho Bataung Skills Centre
	If available, specify type.	
55.	No. of initiation schools in the CC area for the last year until present time	7
56.	No. of initiates in the CC area for the last year until present time	• Males: 289 • Females: 70

■ MASHALENG F02 | FACT SHEET ■

	Water sector:	
57.	Number of households with access to piped water in the	Public stand pipes: 767 Private: 41
	CC-area (within 150m)	Hand pumps: none
58.	Number of wells in the CC area.	Permanent: 54 Perennial: 23
59.	Number of dams in the CC area. Indicate whether they	• Communal: 48
	are natural or man-made.	Individual: 222
60.	No. of villages with existing water systems in the CC area	46
61.	Longest and shortest distance to nearest potable water point	5 minute - 2 hours
	(hours/kms) in the CC area.	
62.	Names of villages where supply of potable water is reliable and clean.	Mopooane, Mahase, Letsoaing, Panta, Matebeleng, Mokhatla,
	No. of households concerned	Mokhesi, Liphiring, Mabalane, Ntikoane, Khutong, Mohlanapeng,
		Moreneng, Nama-o-lule, Matsatseng, Phahameng
63.	What kind of water supply projects are planned or under	Planned: Building of water systems to assist in reserving
	implementation in the CC area?	available water sources.
		Under implementation: extension of water pipes/standpipes
		and connections of WASA systems at Qalakheng
64.	Which institutions are in charge of water supply in the CC area?	DRWS and WASA
	Are they locally represented?	

Mohale's Hoek District Council Information Handbook 2009

Source: Councilor & Rural Water Supply

■ MASHALENG F02 | FACT SHEET ■■■

65.	Total kilometer of Tarred roads (i.e. national roads) in the CC area	25 km
66.	Names and lengths of existing roads maintained by DRR in the CC area	Gravel: • Mahase-Ntikoane 10 km • Matsatseng-Qhalasi 5 km
		Takalatsa-Liphiring via Thekiso 25 km Maqhena-St. Patrick 6 km
		Maphohloane-Tšepo 33 km Qalakheng-Bulu-Bulu 10 km
		Earth: • none
67.	Longest and shortest distance (km) of villages to nearest "good" road.	50 m - 2 km
68.	Names of villages without road access in the CC area.	Liphiring, Bolokoe, Mochekoane, Janki, Lkhutloaneng, Ha lekhooe,
	No. of households concerned	Ha Mokhatla, Ntikoane, Matsatseng, Letsoaing, Ha Tšomo
		(Matlapa-masoeu), Liphiring, Hlokomelang
69.	What kind of road projects are planned or under	Planned: Maintanance of roads i.e. Takalatsa-Liphiring 25km
	implementation in the CC area?	and others.
		Under implementation: Maintanance of a road
		Takalatsa-Liphiring and others.
70.	What are the transport infrastructure requirements in the CC area?	Roads* • Footbridges* • Walk-ways*
71.	Which Institutions are in charge of the Road Sector in the CC area?	D.R.R.
	Are they locally represented?	

	Energy sector:	
2.	Number of households with electricity connections in the CC area.	415
	(i.e. LEC connections)	
3.	Number of villages without electricity in the CC area.	58
4.	Number of households using solar energy in the CC area	Solar power: 104 Solar cookers and dryers: 25
).	Number of households using other energy sources in the CC area (specify)	Generator: 26
	Main sources of energy in the CC area	• wood • coal • parraffin • cow dung • gas
	Which institutions are in charge of the electricity sectors in the CC area? Are	L.E.C.
	they locally represented?	

	Communication sector:		
78.	No. of villages with landline telephone in the CC area:	4	
	specify number of households with connections		
79.	No. of villages with cell phone reception in the CC area	62	
80.	No. of villages with local TV reception in the CC area	62	
81.	No. of villages with local radio reception in the CC area	62	
82.	No. of villages with access to postal/mail services in the CC area	N/A	
0	O		
Sour	ee: Councilors		

Trade and commerce sector:	
Number of businesses in the CC-area; specify type	56 (shops, cafes, super markets, taxi businesss,
	car washes, restaurants, egg centre)
Do they have access to specific market for their products?	N/A
Are there any financial institutions (e.g. banks, insurances, credit unions, etc.)	N/A
in the CC area? If yes, provide names and location.	
e: Councilors	
	Number of businesses in the CC-area; specify type Do they have access to specific market for their products? Are there any financial institutions (e.g. banks, insurances, credit unions, etc.) in the CC area? If yes, provide names and location.

	Security sector:	
86.	Number of security service providers in the CC area	• Government (Police): Liphiring police unit • Private: N/A
87.	Number of crime prevention committees in the CC area	10
88.	Names of villages least covered by security services in the CC area.	Maqhena, Bolokoe, Mochekoane, Khasipe, Janki, Sefateng
		(Malebanye), Matsatseng, Majakaneng, Makhapetla, Old Hoek,
		Manyeleng, Hlokomelang, M'atebang, Thoriso, Lehluibi,
		Matlapa-Masoeu (Ha Tšepo), Khitšane, Thabaneng, Ramoitoi,
		Lipeleng, Majapereng, Boikano, Pontšeng, Mokhethi, Letsoaing,
		Matebeleng, Panta, Maseteling, Mahase, Khohlong, Mopooane,
		Khohlong, Motikoane, Khutong, Mohlanapeng, Moreneng (Qhalas
		Nama-o-Lule, Matsatseng, Phahameng, Makhate, Lihojeng, Raph
		Likhutloaneng, Makhineng, Lekhooe, Mokhesi, Mokhatla, Mabala
		Liphiring, Maphohloane, Molomo, Nchoba, Matebeleng, Thuhlo
		(Lekhoaba), Tšolo, Bulu-Bulu, Likueneng, Sekhutlong, Ha Potsan
		Qalakha 1, Qalakha 2
39.	Common types of crime cases reported in the CC area	Common assault • house breaking • sexual abuse
		grazing on preserved grazing land/ range
90.	No. of stock stolen in the last year in the CC area	Cattle: N/A
		Horses: N/A Donkeys: N/A

MASHALENG F02 | FACT SHEET

	Environment sector:	
91.	Names of rare, vulnerable and endangered species in the CC area	Flora (plants): hloenya, moli, sehloko, khomo-ea-balisa, khapumpu,
		Lesoko, phonyoka, hlokoana-la-tsela, poho tšehla, tšupane, khoara,
		labatheke, poone ea litšoene, moretele o mofubelu, phooa, mositsane.
		Fauna (animals): matsa, lipela, lithlolo, mutla, kokolofitoe
92.	Names of areas of interest (that could be protected) within the council area	Caves at Ha Tšepo, caves at Nkurutlane, M'amatsoele, Qalong ea
		Khoiting, Letsatseng la Likhutloaneng, Tsoetsoere, caves of Seqhobol
		Boer caves at Liphiring, Bushman caves at Liphiring, Bushmen graves
		at Liphiring and Boer graves a Liphiring.
93.	Names of villages that are facing severe soil erosion in the CC area.	Ntikoane, Nama o lule, Mohlanapeng, Moreneng Qhalasi,
		Matsatseng, Phahameng, Ha Tšepo, Liphiring, Mabalane, Mochekoe,
		Ha Lekhooe, Likhutloaneng, Mokhatla, Panta, Letsoaing, Makoiling,
		Makhate, Lihojeng, Raphiri, Nchoba, Maphohloane and Matebeleng.
4.	What are the causes for this severe soil erosion in the CC area?	over grazing, burning of grass, walking on one path
		and heavy rains and storms.
)5.	What are the projects existing, planned or under implementation for natural	Existing: Tree plantation, Building dongas
	resource management (e.g. tree planting, gully rehabilitation, rehabilitation of	Ongoing: tree plantation at Liphiring and road construcion
	wetlands, soil erosion etc.) in the CC area	Planned: Tree plantation, water harvesting, construction of roads,
		building of walls to comat soil erosion

MOTLEJOENG F03 | FACT SHEET

MOTLEJOENG F03

	Population:	
1.	Total population of the community council (CC)	24852
2.	Male population in the CC area	9975
3.	Female population in the CC area	14877
4.	Youth population in the CC area (between 15 and 35 years)	Male: 2739
		Female: 3210
5.	Average population per village in the CC area (to be filled later)	
6.	No. of births in the last year in the CC area	249
7.	No. of 5+ deaths in the last year in the CC area	325
8.	Under 5 deaths in the last year in the CC area	87

	CC Profile:	
9.	No. of electoral divisions (EDs) in the CC area	11
10.	No. of villages in the CC area	36
11.	Names of villages in the CC area	Kubake, Thoteng, Motse- Mocha, Mohlakeng, Likhutlong Bochabela,
		Moeaneng, Likhutlong Bophirima. Ha Ramaromo, Ha Sechele,
		Ha Sankatana, Ha Kobo-Tšoeu, Mesitsaneng, Ha Mapotsane,
		Lekhalong , Sekoati, Thaba- Bosiu, Poulo, Senekal, Matsie,
		Potsanyane, Khoaba Lea bua, Tomo, Majakaneng, Kantini,
		Mateleng, Manganeng, Kholokoe, Braakfontain, Rantalenyana,
		Rush, Ntili, Hokoane.
12.	Estimated distance of CC centre from district town (in km and travel time)	N/A
13.	Total area of community council (km²)	N/A

MOTLEJOENG F03 | FACT SHEET |

4.	Total No. of households in the CC area	6502
15.	Average number of persons per household in the CC area	7
	(Average household size)	
16.	No. of women headed households in the CC area	1720
17.	No. of child headed households in the CC area	746
18.	No. of orphans in the CC area:	
	a) Paternal orphans	1393
	b) Maternal orphans	1018
	c) Double orphans	1637
19.	No. of vulnerable children in the CC area	501
20.	No. of boys not attending school in the CC area (below 18 years of age)	190
21.	No of girls not attending school in the CC area (below 18 years of age)	99
22.	No. of persons with disabilities in the CC area.	204
	Specify the forms of disabilities	

	Socio-economic indicators:	
23.	No. of persons receiving food aid in the CC area.	N/A
24.	No. of households with the following expenditures (Maloti per year)	0 – 500: 156
	in the CC area:	501 – 1000: 836
		Above 1000: 3345
25.	Sources of income and the number of concerned households in the CC area	Trade: 1530
		Formal employment: 4312
		Farming: 4460
26.	No. of people generating incomes from other sources in the CC area. Specify	418 (home brewed beer sellers, dress making)
27.	Names and types of associations within the CC area	Mpate sheleng, Ja o sa phela, Mokhatlo oa bacheki,
		Mochaeellano, Tsoha o iketsetse, Stovel, Mokhatlo oa metsi
Source	e: Villagers and Councilors	

MOTLEJOENG F03 | FACT SHEET

	No. of female councilors in the CC area	5
	No. of male councilors in the CC area	8
	No. of CC staff.	13
		Tefo Mofolo CCS - Community security
		Matsepang Molata - Clerical assistant
		Mapule Tšiloane - Accountant
		Maseabata Ditz - Cleaner Tholang Nkosi - Ranger
		Sebitlanane Futsoele - Ranger
		Bohloa Moleleki - Molisana oa likhutsoana
		Tsibisang Ramabili - Molisana oa likhomo
		Thabang Setefane - Mokuti
		Taelo Mageba - Assistant Cleaner

	Agricultural sector:	
1.	Number of households with agricultural plots in the CC area.	2324
2.	Average plot sizes in hectares (ha) in the CC area.	
3.	No. of households having Land Titles (e.g. Form C Lease) in the CC area.	3439
4.	Three main crops produced in the CC area.	Maize Sorgum Beans
5.	Three main livestock herded in the CC area.	· Cattle · Sheep · Goats
6.	Size of public land (hectares of range land) within the CC area.	N/A
7.	List the agricultural services providers available in the CC area	Government: Ministry of Agriculture
	(government and NGO's:)?	NGOs: World Vision, Teba, Unicef
8.	What kind of agricultural projects are planned or under	Planned: block farming, winter gropping
	implementation in the CC area?	Under implementation: mantloane, thuo ea likhutsoane

MOTLEJOENG F03 | FACT SHEET

	Three most prevalent diseases in the CC area	• TB • HIV/AIDS • Diabetes
2.	Names of health centres in the CC area	Government: Ntsekhe Hospital
		NGOs: Dr. Makhube
		Dr. Moshoeshoe
3.	Longest and shortest distance to nearest Health centre (in hours or km)	30 minutes shorts and 11/2 longer
4.	Names of villages whose access to health facilities is worst:	Ha Joang, Thaba Putsoa, Maphakela, Majakaneng, Katinti Mateleng,
	no. of people affected	Manganeng, Sankatana, Kobo Tšoeu, Tlali, Mojoa, Ha Mokhesi
5.	Readiness of undergoing VCT (Voluntary Counseling and Testing)	• High
	in the CC area.	Medium
		• Low
6.	Level of interest to get the results of the test in the CC area	• High
	(Tick the appropriate situation).	Medium
		• Low
7.	No. of people dependent on home based care in the CC area.	324
8.	No. of HIV and AIDS support groups in the CC area	58
9.	No. of households with toilets in the CC area	Water Systems: 412

	Number of Secondary Schools in the CC area	Private and individually owned: 1
	Number of Secondary Schools in the CC area	
	Number of Secondary Schools in the Go area	Government: N/A NGOs (e.g. churches): N/A
		Private and individually owned: N/A
	Number of High Schools in the CC area	Government: 1 NGOs (e.g. churches): 4
		Private and individually owned: N/A
	Estimated years of school attendance (not official years)in the CC area:	
	a) Primary School	7
	b) Secondary School	4
	c) High School	3
	No of school drop outs in the CC area:	414
	c) Primary School	105
	d) Secondary School	162
	c) High School	
	Names of Farmers Training Centres (FTC's) in the CC area	N+
	Names of other vocational training schools in the CC area:	Ntlafatso Training Skills
i	if available, specify type	
	No. of initiation schools in the CC area for the last year until present time	13
	No. of initiates in the CC area for the last year until present time	Male: 485 Female: N/A

	Water sector:	
1.	Number of households with access to piped water in the	Public stand pipes: 2019
	CC area (within 150 m):	• Private: 185 • Hand pumps: 23
2.	Number of wells in the CC area.	Permanent: 185 Perennial: 35
3.	Number of dams in the CC area. Indicate whether they	• Communal: 29
	are natural or man-made.	• Individual: 35
4.	No. of villages with existing water systems in the CC area	31
5.	Longest and shortest distance to nearest potable water point	5 minutes shorts, 30 minutes longest
	(hours/kms) in the CC area.	
6.	Names of villages where supply of potable water is reliable and clean.	
	No. of households concerned	
7.	What kind of water supply projects are planned or under	Planned: Public stand pipe
	implementation in the CC area?	Under implementation: N/A
8.	Which institutions are in charge of water supply in the CC area?	WASA, RVWS, RWS
	Are they locally represented?	

	Roads sector:	
	Total kilometer of Tarred roads (i.e. national roads) in the CC area	14 km Councillors
2.	Names and lengths of existing roads maintained by DRR in the CC area	Gravel: • Ha sechele Road 7 km • Ha Maphakela road 12 km
		Mesitsaneng to Ha Mokhosi 15 km
		Earth:
3.	Longest and shortest distance (km) of villages to nearest "good" road.	3 km
4.	Names of villages without road access in the CC area:	
	No. of households concerned	
5.	What kind of road projects are planned or under	Planned: • Ho lokisa litsela tsa makoloi
	implementation in the CC area?	Tsela tse kenang metseng
		Tlas'a ts'ebetso: tukiso ea tsela ea Maphakela
		Planned: tar roads in all
		Under implementation: Maphakela road
6.	What are the transport infrastructure requirements in the CC area?	Roads
		• Intermediate means of Transport: - footbridges - walk-ways
7.	Which Institutions are in charge of the Road Sector in the CC area?	
	Are they locally represented?	

	Energy sector:	
1.	Number of households with electricity connections in the CC area.	2594
	(i.e. LEC connections)	
2.	Number of villages without electricity in the CC area.	24
3.	Number of households using solar energy in the CC area	Solar power: 198
4.	Number of households using other energy sources in the CC area (specify)	Solar cookers and dryers: 46
5.	Main sources of energy in the CC area	N/A
6.	Which institutions are in charge of the electricity sectors in the CC area?	wood, paraffin, electricity, gas
	Are they locally represented?	
So	ource: Councilors and LEC	

	Communication sector:		
1.	No. of villages with landline telephone in the CC area:	13	
	specify number of households with connections		
2.	No. of villages with cell phone reception in the CC area	36	
3.	No. of villages with local TV reception in the CC area	36	
4.	No. of villages with local radio reception in the CC area	36	
5.	No. of villages with access to postal/mail services in the CC area	36	
Cour	ce: Councilor		

	Trade and commerce sector:	
1.	Number of Businesses in the CC-area; specify type	98 (general dealer, cafes, hard wares hotels,
		lodges bars, supermakets)
2.	Do they have access to specific market for their products?	Yes
3.	Are there any financial institutions (e.g. banks, insurances, credit unions, etc)	Yes, Nedbank, Standard Lesotho Bank, Teba,
	in the CC area? If yes, provide names and location.	JP finance, L.N.I.G, Kente cash loan

	Security sector:	
1.	Number of security service providers in the CC area	Government (Police): 1 (L.M.P.S) Private: None
2.	Number of crime prevention committees in the CC area	133
3.	Names of villages least covered by security services in the CC area.	
4.	Common types of crime cases reported in the CC area	Sexual offence
5.	No. of stock stolen in the last year in the CC area	Cattle: 73 Sheep: 124 Goats: 14
		Horses: 1 • Donkeys: 6
Sour	ce: Chiefs, Councilors and Villagers	

MOTLEJOENG F03 | FACT SHEET

	Names of rare, vulnerable and endangered species in the CC area	Flora (plants): hloenya, phate ea ngaka, sehlooko, lengana
		Fauna (animals): hare and rock dasse
2.	Names of areas of interest (that could be protected) within the council area	Motlejoeng (carnibal caves)
3.	Names of villages that are facing severe soil erosion in the CC area.	Ha Tsie, Ha Moiketsi, Koung, Ha Khajoane, Motšoane, Ha Tota,
		Molefane, Ha Molike, Ha Elia, Sefateng, Likhutloaneng, Topa,
		Liphamoleng, Matholoane, Lepekola, Nkonyana, Ha Sello,
		Ha Leranti, Moeling, Titimisi, Tsenekeng, Ha Ramofare, Ha Ntoana
4.	What are the causes for this severe soil erosion in the CC area?	Overgrazing heavy rains and topology
5.	What are the projects existing, planned or under implementation for Natural	Existing: • building donga • mantloane
	Resource Management (e.g., tree planting, gully rehabilitation, rehabilitation	Ongoing: • tree planting
	of wetlands, soil erosion) in the CC area	Planned: • tree planting • gully rehabilitation

KHOELENYA F04 | FACT SHEET |

KHOELENYA F04

1.	Total population of the community council (CC)	22 424
2.	Male population in the CC area	10873
3.	Female population in the CC area	11551
1.	Youth population in the CC area (between 15 and 35 years)	Male:
		Female:
5.	Average population per village in the CC area (to be filled later)	
ŝ.	No. of births in the last year in the CC area	647
7.	No. of 5+ deaths in the last year in the CC area	708
8.	Under 5 deaths in the last year in the CC area	136

	CC Profile:	
1.	No. of electoral divisions (EDs) in the CC area	11
2.	No. of villages in the CC area	162
3.	Names of villages in the CC area (to be attached)	
4.	Estimated distance of CC centre from district town (in km and travel time)	30 km
5.	Total area of community council (km²)	297.97 km2

	Social indicators:	
1.	Total No. of households in the CC area	7030
2.	Average number of persons per household in the CC area	8
	(Average household size)	
3.	No. of women headed households in the CC area	1902
4.	No. of child headed households in the CC area	461
5.	No. of orphans in the CC area:	
	a) Paternal orphans	1216
	b) Maternal orphans	857
	c) Double orphans	800
6.	No. of vulnerable children in the CC area	933
7.	No. of boys not attending school in the CC area (below 18 years of age)	1098
8.	No of girls not attending school in the CC area (below 18 years of age)	881
9.	No. of persons with disabilities in the CC area.	223
	Specify the forms of disabilities	Mental

	No. of persons receiving food aid in the CC area.	48
2.	No. of households with the following expenditures (Maloti per year)	0 – 500: 1160
	in the CC area:	501 – 1000: 188
		Above 1000: 168
3.	Sources of income and the number of concerned households in the CC area	Trade: 36
		Formal employment: 895
		Farming: 2329
4.	No. of people generating incomes from other sources in the CC area. Specify	110 · Grinding and selling stones · Selling wood
5.	Names and types of associations within the CC area	Mpate sheleng – funeral Ntho tse ntle lia iketsetsoa
		Lekunutu
		Tsohang batho ba Makhabane
		Namoha ke fete

KHOELENYA F04 | FACT SHEET

	Gender:		
1.	No. of female councilors in the CC area	6	
2.	No. of male councilors in the CC area	5	
3.	No. of CC staff. (Attach list and specify job titles)		

	Agricultural sector:	
1.	Number of households with agricultural plots in the CC area.	4039
2.	Average plot sizes in hectares (ha) in the CC area.	1.21 hectares
3.	No. of households having land titles (e.g. Form C lease) in the CC area.	1000
4.	Three main crops produced in the CC area.	· Sorghum · Maize · Beans
5.	Three main livestock herded in the CC area.	· Cows · Sheep · Goats
6.	Size of public land (hectares of range land) within the CC area.	
7.	List the agricultural services providers available in the CC area	Government: Ministry of Agric.
	(government and NGO's:)?	NGOs: • World Vision • SanREMP
8.	What kind of agricultural projects are planned or under	Planned: Block farming
	implementation in the CC area?	Under implementation: Mantloane, irrigation, soil conservation,
		range management, dam construction, tree planting,
		food production

	Health sector:	
1.	Three most prevalent diseases in the CC area	• TB • HIV/AIDS • Lebanta
2.	Names of health centres in the CC area	Government:
		NGOs: • Morifi Health centre • Holy Cross health centre
3.	Longest and shortest distance to nearest Health centre (in hours or km)	1.5 km to 10km
4.	Names of villages whose access to health facilities is worst.	
	No. of people affected	
5.	Readiness of undergoing VCT (Voluntary Counseling and Testing)	• Low
	in the CC area.	
6.	Level of interest to get the results of the test in the CC area	• Low
	(Tick the appropriate situation).	
7.	No. of people dependent on home based care in the CC area.	208
8.	No. of HIV and AIDS support groups in the CC area	43
9.	No. of households with toilets in the CC area	Water Systems: • VIP: 720 • Other types: 452
Soul	rce: Councilor	

KHOELENYA F04 | FACT SHEET |

	Number of primary schools in the CC-area	Government: 3 NGOs (e.g. churches): 13	
		Private and individually owned:	
	Number of secondary schools in the CC-area	Government: N/A NGOs (e.g. churches): 2	
		Private and individually owned: N/A	
3.	Number of high schools in the CC-area	Government: NGOs (e.g. churches):	
		Private and individually owned:	
ļ.	Estimated years of school attendance (not official years)in the CC-area:		
	a) Primary School	7	
	b) Secondary School	3	
	c) High School		
5.	No of school drop outs in the CC-area:	547	
	c) Primary School		
	d) Secondary School		
	c) High School		
ŝ.	Names of farmers training centres (FTC's) in the CC area		
7.	Names of other vocational training schools in the CC area.		
	If available, specify type		
3.	No. of initiation schools in the CC area for the last year until present time	7	
9.	No. of initiates in the CC area for the last year until present time	Male: 383 Female: N/A	

	Water sector:	
1.	Number of households with access to piped water in the	Public stand pipes: 3129
	CC area (within 150 m):	• Private: • Hand pumps: 378
2.	Number of wells in the CC area.	Permanent: 54 Perennial: 94
3.	Number of dams in the CC area. Indicate whether they	• Communal: 40
	are natural or man-made.	• Individual: 618
4.	No. of villages with existing water systems in the CC area	57
5.	Longest and shortest distance to nearest potable water point	5 minutes shorts, 2 hours longest
	(hours/kms) in the CC area.	
6.	Names of villages where supply of potable water is reliable and clean:	
	no. of households concerned	
7.	What kind of water supply projects are planned or under	Planned: Piped systems
	implementation in the CC area?	Under implementation: Piped systems
8.	Which institutions are in charge of water supply in the CC area?	Rural Water Supply
	Are they locally represented?	No
Sour	ce: Councilor and Chiefs	

KHOELENYA F04 | FACT SHEET

	Roads sector:	
1.	Total kilometer of tarred roads (i.e. national roads) in the CC area	2 km
2.	Names and lengths of existing roads maintained by DRR in the CC area	Gravel:
		Earth:
3.	Longest and shortest distance (km) of villages to nearest "good" road.	1km to 8km
4.	Names of villages without road access in the CC area:	
	no. of households concerned	
5.	What kind of road projects are planned or under	Planned: Gravel and Earth
	implementation in the CC area?	Under implementation:
6.	What are the transport infrastructure requirements in the CC area?	• Roads • Footbridges
7.	Which institutions are in charge of the road sector in the CC area?	DRR
_	Are they locally represented?	No
Sour	ce: Councilors	

	Energy sector:	
1.	Number of households with electricity connections in the CC area.	56
	(i.e., LEC connections)	
2.	Number of villages without electricity in the CC area.	125
3.	Number of households using solar energy in the CC area	Solar power: 213 Solar cookers and dryers:
4.	Number of households using other energy sources in the CC area (specify)	9 Generators
5.	Main sources of energy in the CC area	Wood
6.	Which institutions are in charge of the electricity sectors in the CC area?	LEC
	Are they locally represented?	No
Source	ce: Councilor	

	Communication sector:		
1.	No. of villages with landline telephone in the CC area.	0	
	Specify number of households with connections		
2.	No. of villages with cell phone reception in the CC area	145	
3.	No. of villages with local TV reception in the CC area	0	
4.	No. of villages with local radio reception in the CC area	89	
5.	No. of villages with access to postal/mail services in the CC area	1	

	Trade and commerce sector:	
1.	Number of Businesses in the CC area. Specify type	1 - supermarket 62 - shops
2.	Do they have access to specific market for their products?	No
3.	Are there any financial institutions (e.g., banks, insurances, credit unions) in	No
	the CC area? If yes, provide names and location.	
Sourc	e: Councilors	

	Number of security service providers in the CC area	Government (Police): 1 Private:
	Number of crime prevention committees in the CC area	67
3.	Names of villages least covered by security services in the CC area.	
4.	Common types of crime cases reported in the CC area	• Rape • Theft • Fights
5.	No. of stock stolen in the last year in the CC area	Cattle: 2 • Sheep: 1 • Goats: • Horses: 1 • Donkeys:

KHOELENYA F04 | FACT SHEET |

1.	Names of rare, vulnerable and endangered species in the CC area	Flora (plants): traditional medicine, lekhala la thaba, mohlomo, qokoa,
		mohloare, morifi, poone ea tšoene, khoara, mositsane, letapisa, khomo
		ea balisa, setjoetlane
		Fauna (animals): rabbits, pela, tlholo, letsa, jackal, porcupine, mochalla
2.	Names of areas of interest (that could be protected) within the council area	Morifi, Letsoapong la Ramoipone, Letsoapong la Sekolong,
		Ha Motoe (Bushman cave)
3.	Names of villages that are facing severe soil erosion in the CC area.	All villages
	What are the causes for this severe soil erosion in the CC area?	Overgrazing and heavy rains
1.	What are the projects existing, planned or under implementation for natural	Existing: Tree planting
5.	resource management (e.g., tree planting, gully rehabilitation, rehabilitation	Ongoing: Gully rehabilitation, tree planting
	of wetlands, soil erosion) in the CC area	Planned: sekhakeletsi, soil erosion prevention, rehabilitation of wetland

TEKE F05

	Population:	
1.	Total population of the community council (CC)	8507
2.	Male population in the CC area	3632
3.	Female population in the CC area	4875
4.	Youth population in the CC area (between 15 and 35 years)	Male: 1404
		Female: 1766
5.	Average population per village in the CC area (to be filled later)	
6.	No. of births in the last year in the CC area	128
7.	No. of 5+ deaths in the last year in the CC area	84
8.	Under 5 deaths in the last year in the CC area	61
Sour	ce: Councilors and Chiefs	

	No. of electoral divisions (EDs) in the CC area	9
2.	No. of villages in the CC area	54
3.	Names of villages in the CC area	Thaba Phiri, Ha Pekenene, 'Malekopo, Motsekuoa, Ha Moseneke,
		Ha Salemane, Ha Ramolahlehi, Ha Moroke, Makhesuoeng, Ha Monehela,
		Ha Ralefatla, Ha Qone, Ha Nthoa- Ntšo, Ha Ntsibi, Ha Suoane, Ha Ramoro
		Matebeleng, Ha Tloko, Selemo, Mootsinyane, Mabula, Mateisi, Makunyane,
		Maporoteng, Rankopane, Khalo, Lekhoaleea, Lelinyane, Qhobosheaneng,
		Ha Sebatli, Ha Sebareboi, Ha Ramonyatsi, Khoro-e-betloa, Ha Mosiane,
		Ha Lechele, Tšoeneng, Matebeleng, Motlomong, Ha Mokali-Motšo,
		Ha Mafethe, Ha Ramokhu, Khokhotsing, Ha Teke, Tiping, Shopong,
		Ha Noto, Ha Moiketeki, Monyameng, Makilanyaneng, Ha Lesala,
		Liphakoaneng, Maqhatseng, Ha Sebabatso, Ha Qheku.
ļ.	Estimated distance of CC centre from district town (in km and travel time)	52 1hr and 30 min
5.	Total area of community council (km²)	174.32 km²

TEKE F05 | FACT SHEET

	Social indicators:	
1.	Total No. of households in the CC area	1613
2.	Average number of persons per household in the CC area	
	(Average household size)	3-7
3.	No. of women headed households in the CC area	275
4.	No. of child headed households in the CC area	65
5.	No. of orphans in the CC area:	
	a) Paternal orphans	218
	b) Maternal orphans	65
	c) Double orphans	171
6.	No. of vulnerable children in the CC area	359
7.	No. of boys not attending school in the CC area (below 18 years of age)	115
8.	No of girls not attending school in the CC area (below 18 years of age)	78
9.	No. of persons with disabilities in the CC area.	82 - mental illness, deafness, blindness, impaired legs,
	Specify the forms of disabilities	paralysis and old age

	Socio-economic indicators:	
1.	No. of persons receiving food aid in the CC area.	97
2.	No. of households with the following expenditures (Maloti per year)	0 - M500: 169
	in the CC area:	M501 - M1000: 942
		M1000 and above: 435
3.	Sources of income and the number of concerned households in the CC area	Trade: 43
		Formal Employement: 862
		Farming: 989
4.	No. of people generating incomes from other sources in the CC area. Specify	0
5.	Names and types of associations within the CC area	Ke Bophelo Support group, Thusano Matla, Ratanang Metsing, Ikaheng
		Lecheche, Mpatesheleng Burial Society, Khauhelo Support Group,
		Mokhatlo oa Liphoofolo, Mokhatlo oa Temo, Makilanyane Support group,
		Molibetsane Children Charity, Mokhatlo oa Lieta.
Sourc	ee: Clinic and Councilors	

	Gender:	
1.	No. of female councilors in the CC area	3
2.	No. of male councilors in the CC area	6
3.	No. of CC staff.	Thabang Khutlane - Community Council Secretary
		Mabolokang Nkolokoane - Clerical Assistant
		Thopempe Mayekiso - Cleaner
		Lethena Mohale - Messenger
		Paseka Pheko - Watchman
Source	e: Councilors	

	Agricultural sector:	
1.	Number of households with agricultural plots in the CC area.	3458
2.	Average plot sizes in hectares (ha) in the CC area.	3 to 5 hectares
3.	No. of households having land titles (e.g. Form C lease) in the CC area.	2586
4.	Three main crops produced in the CC-area.	Maize Beans Sorghum
5.	Three main livestock herded in the CC-area.	Cattle
6.	Size of public land (hectares of range land) within the CC area.	8822
7.	List the agricultural services providers available in the CC area	Government: Ministry of Agriculture, Food Security and Forestry
	(government and NGO's:)?	NGOs: World Vision
8.	What kind of agricultural projects are planned or under	Planned: Irrigation project
	implementation in the CC area?	Under implementation: Tree planting

TEKE F05 | FACT SHEET

1.	Three most prevalent diseases in the CC area	TB · High blood · HIV and AIDS
2.	Names of health centres in the CC area	Government: Mootsinyane Clinic
		NGOs:
3.	Longest and shortest distance to nearest Health centre (in hours or km)	Shortest: 3 km Longest: 26 km/ 4 hours
4.	Names of villages whose access to health facilities is worst:	
	no. of people affected	
5.	Readiness of undergoing VCT (Voluntary Counseling and Testing)	• Medium
	in the CC area.	
6.	Level of interest to get the results of the test in the CC area	Medium
7.	No. of people dependent on home based care in the CC area.	176
8.	No. of HIV and AIDS Support Groups in the CC area	4
9.	No. of households with toilets in the CC area	Water Systems: None VIP: 23 Other types:

	Number of primary schools in the CC area	Government: 4 NGOs (e.g. churches): 4
		Private and individually owned: none
2.	Number of secondary schools in the CC area	Government: none NGOs (e.g. churches): none
		Private and individually owned: none
3.	Number of high schools in the CC area	Government: NGOs (e.g. churches):
		Private and individually owned:
4.	Estimated years of school attendance (not official years)in the CC area:	
	a) Primary school	7 - 9
	b) Secondary school	
	c) High school	
5.	No of school drop outs in the CC area:	1227
	c) Primary school	
	d) Secondary school	
	c) High School	
6.	Names of farmers training centres (FTCs) in the CC area	None
7.	Names of other vocational training schools in the CC-area:	Mokhatlo oa Lieta: Girls learn how to sew and make shoes.
	if available, specify type	
8.	No. of initiation schools in the CC area for the last year until present time	18
9.	No. of initiates in the CC area for the last year until present time	Males: 257 Females: 696

■ TEKE F05 | FACT SHEET ■

1.	Number of households with access to piped water in the	Public stand pipes: 515
	CC area (within 150 m):	
		Private: • Hand pumps:
2.	Number of wells in the CC area.	Permanent: 760 Perennial:
3.	Number of dams in the CC area. Indicate whether they	• Communal: 10
	are natural or man-made.	Individual:
4.	No. of villages with existing water systems in the CC area	4
5.	Longest and shortest distance to nearest potable water point	Shortest: 5 meters/ 1 minute
	(hours/kms) in the CC area.	Longest: 16km/ 2 hour
6.	Names of villages where supply of potable water is reliable and clean:	Thaba Phiri, Ha Pekenene, 'Malekopo, Motsekuoa, Ha Moseneke,
	no. of households concerned	Ha Salemane, Ha Ramolahlehi, Ha Moroke, Makhesuoeng, Ha Monehei
		Ha Ralefatla, Ha Qone, Ha Nthoa-Ntšo, Ha Ntsibi, Ha Suoane,
		Ha Ramoroa, Matebeleng, Ha Tloko, Makunyane, Maporoteng,
		Rankopane, Khalo, Lekhoaleea, Lelinyane, Qhobosheaneng, Ha Sebatli
		Ha Sebareboi, Ha Ramonyatsi, Khoro-e-betloa, Ha Mosiane, Ha Lechele
		Tsoeneng, Matebeleng, Motlomong, Ha Mokali-Motšo, Ha Mafethe,
		Ha Ramokhu, Khokhotsing, Ha Teke, Tiping, Shopong, Ha Noto,
		Ha Moiketeki, Monyameng, Makilanyaneng, Ha Lesala, Liphakoaneng,
		Maqhatseng, Ha Sebabatso, Ha Qheku.
7.	What kind of water supply projects are planned or under	Planned: Provision of clean water supply
	implementation in the CC area?	Under implementation: None
8.	Which institutions are in charge of water supply in the CC area?	Rural Water Supply.
	Are they locally represented?	No.

Total kilometer of Tarred roads (i.e. national roads) in the CC area	None
Names and lengths of existing roads maintained by DRR in the CC area	Gravel: Mesitsaneng to Monehela 38 km
	Earth: none
Longest and shortest distance (km) of villages to nearest "good" road.	Shortest: 2 meters Longest: 17 km
Names of villages without road access in the CC area.	Thaba Phiri, Ha Pekenene, 'Malekopo, Motsekuoa, Ha Moseneke,
No. of households concerned	Ha Salemane, Ha Ramolahlehi, Ha Moroke, Makhesuoeng,
	Ha Monehela, Ha Ralefatla, Ha Qone, Ha Nthoa- Ntšo, Ha Ntsibi,
	Ha Suoane, Ha Ramoroa, Matebeleng, Ha Tloko, Makunyane,
	Maporoteng, Rankopane, Khalo, Lekhoaleea, Lelinyane,
	Qhobosheaneng, Ha Sebatli, Ha Sebareboi, Ha Ramonyatsi,
	Khoro-e-betloa, Ha Mosiane, Ha Lechele, Tsoeneng, Matebeleng,
	Motlomong, Ha Mokali-Motšo, Ha Mafethe, Ha Ramokhu,
	Khokhotsing, Ha Teke, Tiping, Shopong, Ha Noto, Ha Moiketeki,
	Monyameng, Makilanyaneng, Ha Lesala, Liphakoaneng,
	Maqhatseng, Ha Sebabatso, Ha Qheku.
What kind of road projects are planned or under	Planned: • Reconstruction of Mesitsaneng to Monehela road
implementation in the CC area?	Rebuilding of Mootsinyane and Maphutšeng Bridge
	Nthoa-Ntšo to Tiping road
	Rakontane to Teke road
What are the transport infrastructure requirements in the CC area?	Roads
	Intermediate means of Transport:
	- Footbridges - Walk-ways
Which Institutions are in charge of the Road Sector in the CC area?	Department of Rural Roads (DRR)
Are they locally represented?	No.

■ TEKE F05 | FACT SHEET ■■■

	Number of households with electricity connections in the CC area.	None
	(i.e. LEC connections)	
2.	Number of villages without electricity in the CC area.	54
3.	Number of households using solar energy in the CC area	Solar power: 37 Solar cookers and dryers:
4.	Number of households using other energy sources in the CC area (specify)	3 Generators
5.	Main sources of energy in the CC area	fire wood, cow dung, parrafin and gas
6.	Which institutions are in charge of the electricity sectors in the CC area?	None
	Are they locally represented?	

	Communication sector:	
1.	No. of villages with landline telephone in the CC area:	54 villages
	specify number of households with connections	1613 households
2.	No. of villages with cell phone reception in the CC area	None
3.	No. of villages with local TV reception in the CC area	None
4.	No. of villages with local radio reception in the CC area	54
5.	No. of villages with access to postal/mail services in the CC area	None

	Trade and commerce sector:	
1.	Number of Businesses in the CC area. Specify type	• 10 cafes • 4 taverns • 2 taxis
2.	Do they have access to specific market for their products?	No
3.	Are there any financial institutions (e.g., banks, insurances, and credit unions) in the CC area? If yes, provide names and location.	No
Sour	ce: Councilors	

TEKE F05 | FACT SHEET

	Security sector:	0 (DE) N
	Number of security service providers in the CC area	Government (Police): None
<u>2</u> .		Mohale's Hoek Police Private: None
3.	Number of crime prevention committees in the CC area	22
ļ.	Names of villages least covered by security services in the CC area.	Thaba Phiri, Ha Pekenene, 'Malekopo, Motsekuoa,
		Ha Moseneke, Ha Salemane, Ha Ramolahlehi, Ha Moroke,
		Makhesuoeng, Ha Monehela, Ha Ralefatla, Ha Qone,
		Ha Nthoa-Ntšo, Ha Ntsibi, Ha Suoane, Ha Ramoroa, Matebeleng,
		Ha Tloko, Selemo, Mootsinyane, Mabula, Mateisi, Makunyane,
		Maporoteng, Rankopane, Khalo, Lekhoaleea, Lelinyane,
		Qhobosheaneng, Ha Sebatli, Ha Sebareboi, Ha Ramonyatsi,
		Khoro-e-betloa, Ha Mosiane, Ha Lechele, Tšoeneng, Matebeleng
		Motlomong, Ha Mokali-Motšo, Ha Mafethe, Ha Ramokhu,
		Khokhotsing, Ha Teke, Tiping, Shopong, Ha Noto, Ha Moiketeki,
		Monyameng, Makilanyaneng, Ha Lesala, Liphakoaneng,
		Maqhatseng, Ha Sebabatso, Ha Qheku.
j.	Common types of crime cases reported in the CC area	• Cattle: 3 • Sheep: 20 • Goats: 30
	No. of stock stolen in the last year in the CC area	Horses: 8 • Donkeys: None

TEKE F05 | FACT SHEET

	Names of rare, vulnerable and endangered species in the CC area	Flora (plants): hloenya, kharetsane, leshoma, maleleka,
		Khomo ea balisa, khoara, poho tšehla, kuena.
		Fauna (animals): lipela, 'mutlanyane, tšoene, khatla, tlholo
	Names of areas of interest (that could be protected) within the council area	Sankoase Lekhohlong
	Names of villages that are facing severe soil erosion in the CC area.	Liphookoaneng, Makilanyane, Ha Lesala, Maqhatseng,
		Mootsinyane, Pocheng, Phuleng, Tiping.
3.	What are the causes for this severe soil erosion in the CC area?	Burning of grass
		Ploughing in wrong direction
l	What are the projects existing, planned or under implementation for natural	Existing: Building of dongas
	resource management (e.g., tree planting, gully rehabilitation, rehabilitation	Ongoing: Planting of trees
	of wetlands, and soil erosion.) in the CC area	Planned: Gully rehabilitation

MOOTSINYANE F06 | FACT SHEET

MOOTSINYANE F06

	Population:	
1.	Total population of the community council (CC)	9995
2.	Male population in the CC area	4743
3.	Female population in the CC area	5252
4.	Youth population in the CC area (between 15 and 35 years)	Male: 1766
		Female: 1824
5.	Average population per village in the CC area (to be filled later)	
6.	No. of births in the last year in the CC area	170
7.	No. of 5+ deaths in the last year in the CC area	199
8.	Under 5 deaths in the last year in the CC area	30
Sou	rce: Bureau of Statistics	

	CC Profile:	
	No. of electoral divisions (EDs) in the CC area	11
2.	No. of villages in the CC-area	49
3.	Names of villages in the CC area	Beketsane, Ha Pholo, Ha Makoae, Ha Lesibo, Tlaling, Ha Lengau,
		Mokhoele, Phasu Mokhoele, Qeneng, Ramothobi, Katiba, Tlokoeng,
		Shalane, Ha Lesaoana, Sebataolong, Makilanyaneng, Khokhotsaneng,
		Borakapane, Sekoaing, Seliane, Phuthing, Ha Mohapi, Sekhutloaneng,
		Lekhalong, Anone, Marakong, Ha Mohlomi, Ha Malephane, Khohlong,
		Phuthing 2, Raqoatha, Moeaneng, Matlapeng, Boritsa, Bochabela,
		Tsekong, Ha Mocheko, Ha Beka, Matolong, Mohlakaneng, Ha Thabo,
		Fika La Tsoene, Moreneng, Moeaneng, Ha Raisa, Tsola, Likotsi,
		Thaba-Bosiu, Mok'hopha.
4.	Estimated distance of CC centre from district town (in km and travel time)	48 km 4 hours
5.	Total area of community council (km²)	183.16 km²

MOOTSINYANE F06 | FACT SHEET I

	Social indicators:	
1.	Total No. of households in the CC-area	2268
2.	Average number of persons per household in the CC-area	10
	(Average household size)	
3.	No. of women headed households in the CC-area	1710
4.	No. of child headed households in the CC-area	366
5.	No. of orphans in the CC-area:	1681
	a) Paternal orphans	994
	b) Maternal orphans	385
	c) Double orphans	302
6.	No. of vulnerable children in the CC-area	176
7.	No. of boys not attending school in the CC-area (below 18 years of age)	282
8.	No of girls not attending school in the CC-area (below 18 years of age)	133
9.	No. of persons with disabilities in the CC-area: specify the	82 - botholo, bofofu, boritsa, mentally-ill, bomumu, masapo
	forms of disabilities	
Sour	ce: Councilors	

	Socio-economic indicators:	
1.	No. of persons receiving food aid in the CC area.	285
2.	No. of households with the following expenditures (Maloti per year)	0 –500: 1887
	in the CC area:	501 – 1000: 2122
		Above 1000: 714
3.	Sources of income and the number of concerned households in the CC area	Trade: 57
		Formal employment: 892
		Farming: 4362
4.	No. of people generating incomes from other sources in the CC area. Specify	
5.	Names and types of associations within the CC area	Mpate-sheleng, Kopanang Basotho, Kopanang-Basali (Grocery),
		Miim, Rural Selfhelp Development Association, Lisheleng-Mpate,
		Hareeng-Basotho, Kopano ke Matla (Grocery), Ubuntu Burial Society.
Sourc	se: Councilors and Villagers	

MOOTSINYANE F06 | FACT SHEET

	Gender:	
1.	No. of female councilors in the CC area	3
2.	No. of male councilors in the CC area	8
3.	No. of CC staff. (Attach list and specify job titles)	Community Council Secretary - 'Malerato Clerk - Mavis
		Watchman Cleaner

	Agricultural sector:		
1.	Number of households with agricultural plots in the CC area.	2461	
2.	Average plot sizes in hectares (ha) in the CC area.	10	
3.	No. of households having land titles (e.g. Form C lease) in the CC area.	2488	
4.	Three main crops produced in the CC area.	Maize Sorghum Beans	
5.	Three main livestock herded in the CC area.	Cattle Sheep Beans	
6.	Size of public land (hectares of range land) within the CC area.	10 hectares	
7.	List the agricultural services providers available in the CC area	Government: Ministry of Agriculture	
	(government and NGO's:)?	NGOs: • SANREMP • R.S.D.A.	
8.	What kind of agricultural projects are planned or under	Planned:	
	implementation in the CC area?	Under implementation: Block-farming	

MOOTSINYANE F06 | FACT SHEET |

1.	Three most prevalent diseases in the CC area	HIV/Aids T.B Diahorea
2.	Names of health centres in the CC area	Government: Lithipeng Health Clinic
		NGOs: Holy-Cross Clinic
3.	Longest and shortest distance to nearest Health centre (in hours or km)	Three hours
4.	Names of villages whose access to health facilities is worst.	Ha Pholo, Beketsane, Ha Makoae, Ha Lesibo, Tlokoeng, Shalane,
	No. of people affected	Ha Lesaoana, Sebataolong, Makilanyaneng, Khokhotsaneng, Borakapan
		Sekoaing, Seliane, Phuthing, Mohapi, Mohlomi, Sekhutloaneng, Lekhalor
		Anone, Ha Malephane, Khohlong
5.	Readiness of undergoing VCT (Voluntary Counseling and Testing)	• Medium
	in the CC area.	
ô.	Level of interest to get the results of the test in the CC area	• Medium
	(Tick the appropriate situation).	
7.	No. of people dependent on home based care in the CC area.	227
3.	No. of HIV and AIDS support groups in the CC area	40
9.	No. of households with toilets in the CC area	Water Systems:

	Education sector:	
1.	Number of primary schools in the CC area	Government: 2 NGOs (e.g. churches): 8
		Private and individually owned: N/A
2.	Number of secondary schools in the CC area	Government: N/A NGOs (e.g. churches): N/A
		Private and individually owned: N/A
3.	Number of high schools in the CC area	Government: N/A NGOs (e.g. churches): N/A
		Private and individually owned: N/A
4.	Estimated years of school attendance (not official years)in the CC area:	
	a) Primary school	Eight-Years
	b) Secondary school	N/A
	c) High school	N/A
5.	No of school drop outs in the CC area:	
	c) Primary school	N/A
	d) Secondary school	N/A
	c) High school	N/A
6.	Names of farmers training centres (FTCs) in the CC area	N/A
7.	Names of other vocational training schools in the CC area.	N/A
	If available, specify type	
8.	No. of initiation schools in the CC area for the last year until present time	14
9.	No. of initiates in the CC area for the last year until present time	Males: 258 Females: 67

	Water sector:	
1.	Number of households with access to piped water in the	Public stand pipes: 360
	CC area (within 150 m):	Hand pumps:
2.	Number of wells in the CC area.	Permanent: 44 Perennial: 16
3.	Number of dams in the CC area. Indicate whether they	Communal: 4
	are natural or man-made.	Individual: 3
4.	No. of villages with existing water systems in the CC area	56
5.	Longest and shortest distance to nearest potable water point	34 Minutes
	(hours/kms) in the CC area.	
6.	Names of villages where supply of potable water is reliable and clean.	Ha Raisa, Likotsi, Thaba-Bosiu, Ha Tsola, Moreneng, Moeaneng,
	No. of households concerned	Beka, Ha Mocheko, Raqoatha, Lithipeng, Ha Mohapi, Sekhutloaneng,
		Khohlong, Phuthing, Anone, Lekhalong, Shalane, Ha Lesaoana,
		Qeneng, Seqokathe, Ha Lesibo, Ha Makoae, Ha Pholo.
7.	What kind of water supply projects are planned or under	Planned: Building of water-tanks and Reconstruction of pipes.
	implementation in the CC area?	Under implementation:
8.	Which institutions are in charge of water supply in the CC area?	Rural Water Supply
	Are they locally represented?	It is not Locally represented.
Sour	ce: Chief and Councilors	

MOOTSINYANE F06 | FACT SHEET

	Total kilometre of tarred roads (i.e. national roads) in the CC area	N/A
2.	Names and lengths of existing roads maintained by DRR in the CC area	Gravel:
		Earth:
3.	Longest and shortest distance (km) of villages to nearest "good" road.	5 km
4.	Names of villages without road access in the CC area.	Ha Lesibo, Qeneng, Seelo, Katiba, Phasu-Mokhoele, Sekoaing,
	No. of households concerned	Ha Mohapi, Sekhutloaneng, Phuthing, Ha Malephane, Khohlong,
		Ha Mohlomi, Ha Mocheko, Ha Beka, Ha Tšola
5.	What kind of road projects are planned or under	Planned:
	implementation in the CC area?	Under implementation:
6.	What are the transport infrastructure requirements in the CC area?	Intermediate means of Transport:
		- Footbridges
		- Walk-ways
7.	Which Institutions are in charge of the Road Sector in the CC area?	DRR
	Are they locally represented?	It is not Locally represented.

■ MOOTSINYANE F06 | FACT SHEET ■■■

	Energy sector:	
1.	Number of households with electricity connections in the CC area.	N/A
	(i.e. LEC connections)	
2.	Number of villages without electricity in the CC area.	N/A
3.	Number of households using solar energy in the CC area	Solar power: N/A Solar cookers and dryers: N/A
4.	Number of households using other energy sources in the CC-area (specify)	N/A
5.	Main sources of energy in the CC-area	Wood
6.	Which institutions are in charge of the electricity sectors in the CC area?	N/A
	Are they locally represented?	

	Communication sector:		
1.	No. of villages with landline telephone in the CC area:	N/A	
	specify number of households with connections		
2.	No. of villages with cell phone reception in the CC area	39	
3.	No. of villages with local TV reception in the CC area	1	
4.	No. of villages with local radio reception in the CC area	80 • Radio Lesotho • Moafrika F.M.	
5.	No. of villages with access to postal/mail services in the CC area	73	
Sour	rce: Councilors		

	Trade and commerce sector:	
1.	Number of Businesses in the CC area. Specify type	Cafes: 30
		Supermarket: 1
2.	Do they have access to specific market for their products?	N/A
3.	Are there any financial institutions (e.g. banks, insurances, credit unions, etc)	N/A
	in the CC area? If yes, provide names and location.	
Sourc	ce: Councilors	

■ MOOTSINYANE F06 | FACT SHEET ■

Number of security service providers in the CC area	Government (Police): • Phamong Police Station
Number of Security Service providers in the GO area	Government (Folice). • Friamong Folice Station
	Mohale's Hoek Police Station Private:
Number of crime prevention committees in the CC area	12
Names of villages least covered by security services in the CC area.	Ha Raisa, Ha Tšola, Likotsi, Thaba-Bosiu, Moreneng,
	Fika la Tšoene, Moeaneng, Ha Mocheko, Ha Beka,
	Mohlakaneng, Matolong, Ha-Thabo, Raqoatha, Moeaneng,
	Matlapeng, Boritsa, Moreneng, Bochabela, Tsekong, Seliane,
	Phuthing, Ha Mohapi, Khohlong, Sekhutloaneng, Ha Mohlomi,
	Ha Malephane, Phuthing 2, Anone, Lekhalong, Shalane,
	Ha Lesaoana, Sekoaing, Sebataolong, Khokhotsaneng,
	Borakapane, Tlokoeng, Ha Lesibo, Ha Pholo, Beketsane.
Common types of crime cases reported in the CC area	Violence • Fights • Stock-theft
No. of stock stolen in the last year in the CC area	Cattle: 97
	Horses: • Donkeys:

■ MOOTSINYANE F06 | FACT SHEET |

1.	Names of rare, vulnerable & endangered species in the CC area	Flora (plants): Hloenya, Sehloko, Moretele o Mofubelu, Poho-Tsehla,
		African-Potatoe, Aloe, Khomo ea Balisa, Khoara
		Fauna (animals): 'Mutla, Lipela, Lithlolo, Monkeys, Snakes, Matsa,
		Phokojoe.
2.	Names of areas of interest (that could be protected) within the council area	Bushmen Rock Art and Paintings
3.	Names of villages that are facing severe soil erosion in the CC area.	Ha Makoae, Ha Pholo, Ramothobi, Katiba, Ha Lengau Sekoaing,
		Borakapane, Ha Seliane, Ha Mohapi, Sekhutloaneng, Marakong,
		Tsekong, Boritsa, Ha Mocheko, Ha Beka, Moreneng, Ha Raisa,
		Ha Tšola, Likotsi, Thaba-Bosiu.
4.	What are the causes for this severe soil erosion in the CC area?	Overgrazing
		Poor Agricultural measures i.e. Tlhokahalo ea Liforo
5	What are the projects existing, planned or under implementation for natural	Existing: • Tree-Planting, especially Forestry trees
	resource management (e.g., tree planting, gully rehabilitation, rehabilitation	Grass-plantation
	of wetlands, and soil erosion) in the CC area	Ongoing: • Tree-planting
		Planned: Prevention of Soil erosion by building Blocks

PHAMONG F07

	Population:	
1.	. Total population of the community council (CC)	10366
2.	Male population in the CC area	4797
3.	Female population in the CC area	5569
4.	Youth population in the CC area (between 15 and 35 years)	Male: 1734
		Female: 1877
5.	Average population per village in the CC area (to be filled later	7)
6.	No. of births in the last year in the CC area	141
7.	No. of 5+ deaths in the last year in the CC area	137
8.	Under 5 deaths in the last year in the CC area	40
So	ource: Councilor	-

	CC Profile:	
1.	No. of electoral divisions (EDs) in the CC area	9
2.	No. of villages in the CC area	60
3.	Names of villages in the CC area (to be attached)	Ha Malephane, Janefeke, Liboti, Kheleli, Thoteng, Seteke, Likhohlong,
		Mokoto, Motse-mocha, Phiring Moreng, Mphole, Mpobong, Phalana, Makausi,
		Motse-mocha Ha Leloela, Sehoaba, Ralekhaola, Sealuma, Rachabana,
		Qiqita, Lekhalong, Tlapa-Letšotso, Koti-sephola, Mahlalela, Lithakong,
		Molemo, Saphau, Koethene, Tsoeneng, Hlalele, Thota-peli, Ntja-peli,
		Lethena, Cobo, Makhabane, Tšepong, Hekeng, Sepotong, Ratšoane,
		Makaung, Aupolase, Ramabutsoela, Topisi, Makara, Putsoane, Ntloane,
		Thotaneng, Ntoi, Thepung, Lipeleng, Tlhakoaneng, Maqalikeng, Sekhutlong,
		Seforong, Mafoseng, Tankele, Makhafoleng, Qacha, Matšeseng, Lipakela
4.	Estimated distance of CC centre from district town (in km and travel time)	93 Km
5.	Total area of community council (km²)	142 Km²
Source	e: Councilor and DPU	

PHAMONG F07 | FACT SHEET

tal No. of households in the CC area erage number of persons per household in the CC area verage household size) o. of women headed households in the CC area o. of child headed households in the CC area o. of orphans in the CC area: a) Paternal orphans	1925 5 1168 247 1238
o. of child headed households in the CC area o. of orphans in the CC area:	1168 247 1238
o. of women headed households in the CC area o. of child headed households in the CC area o. of orphans in the CC area:	247 1238
o. of child headed households in the CC area o. of orphans in the CC area:	1238
o. of orphans in the CC area:	
	580
a) Paternal orphans	580
b) Maternal orphans	408
c) Double orphans	250
o. of vulnerable children in the CC area	42
o. of boys not attending school in the CC area (below 18 years of age)	288
of girls not attending school in the CC area (below 18 years of age)	103
o. of persons with disabilities in the CC area.	• blind - 12 • mentally retarded – 17
ecify the forms of disabilities	• deaf - 11
) (of girls not attending school in the CC area (below 18 years of age)

	Socio-economic indicators:	
1.	No. of persons receiving food aid in the CC area.	376
2.	No. of households with the following expenditures (Maloti per year)	264
	in the CC area:	0 –500: 769
		501 – 1000: 546
3.	Sources of income and the number of concerned households in the CC area	Above 1000: 6
		Trade: 27
		Formal employment: 2517
		Farming: 3284
4.	No. of people generating incomes from other sources in the CC area. Specify	• 31- selling animals • 83 – sale of wool and mohair
		• 13 – sale of farm products e.g milk • 11 – sale of vegetables.
5.	Names and types of associations within the CC area	Agriculture: • Ho Ipusa Moiphepi Funeral Schemes: • Mo-Africa,
		Akofang, Ikopanyeng Village police: • Mahokela
Source	ee: WFP and Councilor	

	Gender:	
1.	No. of female councilors in the CC area	6
2.	No. of male councilors in the CC area	3
3.	No. of CC staff. (Attach list and specify job titles)	Alinah Kapo - Community Council Secretary
		Tšepang Maqoko - Clerical Assistant
		Patric Mokhoele - Accounts clerk
		Molauli Polaki - Night watchman
		Pulane Nkone - Cleaner
Source	e: CCS	

۱.	Number of households with agricultural plots in the CC area.	3507
2.	Average plot sizes in hectares (ha) in the CC area.	1.24 hectares
3.	No. of households having land titles (e.g. Form C lease) in the CC area.	2413
4.	Three main crops produced in the CC area.	Maize Beans Sorghum
5.	Three main livestock herded in the CC area.	· Cattle · Sheep · Goats
6.	Size of public land (hectares of range land) within the CC area.	48500 hectares
7.	List the agricultural services providers available in the CC area	Government: Ministry of Agric & Food Security, Phamong Agric
	(government and NGO's:)?	Resource centre NGOs: Serimula, Machobane Rural Self-help
		Development Association, Mimi
8.	What kind of agricultural projects are planned or under	Planned: None
	implementation in the CC area?	Under implementation: Block Farming

■ PHAMONG F07 | FACT SHEET ■

1.	Three most prevalent diseases in the CC area	STI's • Diahorrea • Abdominal pain
2.	Names of health centres in the CC area	Government: Phamong Health Centre
		NGOs: none
3.	Longest and shortest distance to nearest Health centre (in hours or km)	5 hrs
4.	Names of villages whose access to health facilities is worst.	Ha Malephane, Janefeke, Liboti, Kheleli, Thoteng, Seteke, Likhohlong,
	No. of people affected	Mokoto, Motse-mocha, Phiring Moreng, Mphole, Mpobong, Phalana,
		Makausi, Motse-mocha Ha Leloela, Sehoaba, Ralekhaola, Sealuma,
		Rachabana, Qiqita, Lekhalong, Tlapa-Letšotso, Koti-sephola, Mahlalela,
		Lithakong, Molemo, Saphau, Koethene, Tšoeneng, Hlalele, Thota-peli,
		Ntja-peli, Lethena, Cobo, Makhabane, Tšepong, Hekeng, Sepotong,
		Ratšoane, Ntoi, Thepung, Lipeleng, Tlhakoaneng, Maqalikeng,
		Sekhutlong, Seforong, Mafoseng, Tankele, Makhafoleng, Qacha,
		Matšeseng, Lipakela, (5994 affected People)
5.	Readiness of undergoing VCT (Voluntary Counseling and Testing)	• High
	in the CC area.	
6.	Level of interest to get the results of the test in the CC area	• High
	(Tick the appropriate situation).	
7.	No. of people dependent on home based care in the CC area.	30
8.	No. of HIV and AIDS support groups in the CC area	25
9.	No. of households with toilets in the CC area	Water Systems: none VIP: 84 Other types: 501

	Number of primary schools in the CC area	Government: 1 NGOs (e.g. churches): 7
		Private and individually owned: None
	Number of secondary schools in the CC area	Government: None NGOs (e.g. churches): None
		Private and individually owned: None
3.	Number of high schools in the CC area	Government: None NGOs (e.g. churches): 1
		Private and individually owned: None
1.	Estimated years of school attendance (not official years)in the CC area:	
	a) Primary school	7
	b) Secondary school	-
	c) High school	5
5.	No of school drop outs in the CC area:	
	c) Primary school	288
	d) Secondary school	-
	c) High school	21
6.	Names of farmers training centres (FTCs) in the CC area	none
7.	Names of other vocational training schools in the CC area.	none
	If available, specify type	
3.	No. of initiation schools in the CC area for the last year until present time	2
 9.	No. of initiates in the CC area for the last year until present time	Males: 107 Females: None

PHAMONG F07 | FACT SHEET

	Water sector:	
1.	Number of households with access to piped water in the	Public stand pipes: 1788 Private: none
	CC area (within 150m):	Hand pumps: none
2.	Number of wells in the CC area.	Permanent: 60 Perennial: 37
3.	Number of dams in the CC area. Indicate whether they	Communal: 7
	are natural or man-made.	Individual: 27
4.	No. of villages with existing water systems in the CC area	190
5.	Longest and shortest distance to nearest potable water point	50 metres
	(hours/kms) in the CC area.	
6.	Names of villages where supply of potable water is reliable and clean.	Ha Phalana, Makausi, Koti-sephola, Mahlalela, Lithakong, Molemo,
	No. of households concerned	Saphau, Koethene, Tšoeneng, Hlalele, Thota-peli, Ntja-peli, Lethena,
		Thepung, Lipeleng, Tlhakoaneng, Maqalikeng, Sekhutlong, Seforong,
		Mafoseng, Makhafoleng. (246 Malapa)
7.	What kind of water supply projects are planned or under	Planned: extension of water supply .
	implementation in the CC area?	Under implementation: extension of water pipes/standpipes
8.	Which institutions are in charge of water supply in the CC area?	Rural Water Supply
	Are they locally represented?	It is not represented.

Source: Rural Water Supply

	Total kilometer of Tarred roads (i.e. national roads) in the CC area	43 km tarred road 50 km
2.	Names and lengths of existing roads maintained by DRR in the CC area	Gravel: Seaka to Phamong 50 km
		Earth: none
3.	Longest and shortest distance (km) of villages to nearest "good" road.	100 metres
4.	Names of villages without road access in the CC area.	Ha Kheleli, Seteke, Mpobong, Koti-sephola, Mahlalela,
	No. of households concerned	Lithakong, Molemo, Saphau, Koethene, Tšoeneng, Hlalele,
		Thota-peli, Ntja-peli, Cobo, Makhabane, Makere, Thepung,
		Lipeleng, Tlhakoaneng, Maqalikeng, Sekhutlong, Seforong,
		Mafoseng, Tankele, Makhafoleng, Ntoi, Saphau, Sethinya,
		Phatlalla, Mapholaneng, Rachabane. (356 Malapa)
5.	What kind of road projects are planned or under	Planned: Phamong to Teleng road (gravel)
	implementation in the CC area?	Under implementation: Gravel road from Ha Makhabane
		to Ha Taba-li- Atile
6.	What are the transport infrastructure requirements in the CC area?	• Roads*
		• Footbridges*
7.	Which Institutions are in charge of the Road Sector in the CC area?	DRR
	Are they locally represented?	Not represented

■ PHAMONG F07 | FACT SHEET I

	Energy sector:		
1.	Number of households with electricity connections in the CC area.	None	
	(i.e. LEC connections)		
2.	Number of villages without electricity in the CC area.	60	
3.	Number of households using solar energy in the CC area	Solar power. 104	Solar cookers and dryers: 25
4.	Number of households using other energy sources in the CC area (specify)	Generator: 26	
5.	Main sources of energy in the CC-area	Wood	
6.	Which institutions are in charge of the electricity sectors in the CC area?	None	
	Are they locally represented?		

	Communication sector:	
1.	No. of villages with landline telephone in the CC area.	None
	Specify number of households with connections.	
2.	No. of villages with cell phone reception in the CC area	40
3.	No. of villages with local TV reception in the CC area	None
4.	No. of villages with local radio reception in the CC area	60 • Radio Lesotho • Moafrika F.M.
5.	No. of villages with access to postal/mail services in the CC area	none
Sour	ce: Councilors	

	Trade and commerce sector:	
1.	Number of Businesses in the CC area. Specify type	18 cafés
		2 mini supermarkets
2.	Do they have access to specific market for their products?	Selling at local school
3.	Are there any financial institutions (e.g. banks, insurances and credit unions)	No
	in the CC area? If yes, provide names and location.	
Sour	ce: Councilor	-

	Security sector:	
1.	Number of security service providers in the CC area	Government (Police): • Phamong Police Unit
		Private: none
2.	Number of crime prevention committees in the CC area	36
3.	Names of villages least covered by security services in the CC area.	Ha Malephane, Janefeke, Liboti, Kheleli, Thoteng, Seteke, Likhohlong,
		Mokoto, Motse-mocha, Phiring-Moreng, Mphole, Mpobong, Phalana, Makaus
		Motse-mocha Ha Leloela, Sehoaba, Ralekhaola, Sealuma, Rachabana, Qiqit
		Lekhalong, Tlapa Letšotso, Koti-sephola, Mahlalela, Lithakong, Molemo,
		Saphau, Koethene, Tšoeneng, Hlalele, Thota-peli, Ntja-peli, Lethena, Cobo,
		Makhabane, Tšepong, Hekeng, Sepotong, Ratšoane, Ntoi, Thepung, Lipelen
		Tlhakoaneng, Maqalikeng, Sekhutlong, Seforong, Mafoseng, Tankele,
		Makhafoleng, Qacha, Matšeseng, Lipakela
4.	Common types of crime cases reported in the CC area	common assault • house breaking • stock-theft • sexual abuse
_	No. of stock stolen in the last year in the CC area	cattle: none
5.		

PHAMONG F07 | FACT SHEET

	Names of your configurable and and an arrand association the CO area	5 ((1 ·) 11
	Names of rare, vulnerable and endangered species in the CC area	Flora (plants): hloenya, moli, sehloko, khomo ea balisa, khapumpu,
		lesoko, phonyoka, hlokoana la tsela
		Fauna (animals): matsa
	Names of areas of interest (that could be protected) within the council area	none
3.	Names of villages that are facing severe soil erosion in the CC area.	Makaung, Aupolasi, Ramabutsoela, Tapisi, Makara, Putsoane,
		Ntloana, Thotaneng, Moreneng, Matšeseng, Qacha, Lipakela,
		Seforong, Sekonyela, Cobo, Lethena, Liboti, Janefeke, Lekhalong,
		Qiqita, Tlapa Letšotso, Ralekhaola
1.	What are the causes for this severe soil erosion in the CC area?	Over grazing, burning of grass and heavy rain and storm
5	What are the projects existing, planned or under implementation for natural	Existing: Tree plantation, building dongas
	resource management (e.g. tree planting, gully rehabilitation, rehabilitation of	Ongoing: none
	wetlands and soil erosion) in the CC area	Planned: Tree plantation

Source: Councilor

THABANA MOKHELE F08

	Population:	
1.	Total population of the community council (CC)	18808
2.	Male population in the CC area	8936
3.	Female population in the CC area	9872
4.	Youth population in the CC area (between 15 and 35 years)	Male: 3713
		Female: 3915
5.	Average population per village in the CC area (to be filled later)	
6.	No. of births in the last year in the CC area	190
7.	No. of 5+ deaths in the last year in the CC area	250
8.	Under 5 deaths in the last year in the CC area	71
Source	ee: Councilor	-

	No. of electoral divisions (EDs) in the CC area	11
	No. of villages in the CC area	97
	Names of villages in the CC-area (to be attached)	Ha Kaphe, Mphena, Tepa, Matibi, Faskere, Ha Ramatlali, Phohlokong,
		Sekiring, Sepinare, Ntširele, Nomoro-one, Khanyane, Sekunyane, Lehlakeng
		Taele, Khomo-ngoe, Ntsapi, Pekenene, Motho-o-sele, Ramosoeu, Nkone,
		Pakela, Makatseng, Mokhothu, Mahahaneng, Phala, Linokong, Rasebolelo,
		Thabana-Ntšonyana, Kolobere, Moloche, Tšese, Mabaka, Lekhalong, Soere
		Kholoane, Ramohlolonyane, Lithakaling, Chefa, Lefikeng, Matsaung,
		Mokolana, Sehlabaneng, Motsekuoa, Matsoapong, Rathobei, Tsoeu,
		Ratsoeu, Matebeleng, Khanyane, Ralebakeng, Lifateng, Ntširele, Makutoane
		Makhalong, Kopialena, Ralijeng, Lisene, Masita, Folatsane, Mahlalela,
		Moeletsi, Matšeo, Senekane, Belemane, Maqeba, Draaihuk, Tutulung,
		Kalakeng, Bokoro, Mahlelebe, Mothe, Mosotho, Nkoboto, Sehloho,
		Matsekeng, Nk'hu-nk'hu, Letlapeng, Mokunyane, Khoale, Rank'henk'hu,
		Khang-ka-khotso, Seabata, Maboneng, Mosika, Thetela, Qoane, Rampeli,
		Mothetho, Ranyakane, Biane, Manakalali, Maqoala, Moshebi,
	Estimated distance of CC centre from district town (in km and travel time)	34 Km, 45 min
	Total area of community council (km²)	

■ THABANA MOKHELE F08 | FACT SHEET ■

1.	Total No. of households in the CC area	4345
2.	Average number of persons per household in the CC area	4
	(Average household size)	
3.	No. of women headed households in the CC area	1522
4.	No. of child headed households in the CC area	85
5.	No. of orphans in the CC area:	3016
	a) Paternal orphans	1330
	b) Maternal orphans	1063
	c) Double orphans	623
6.	No. of vulnerable children in the CC area	92
7.	No. of boys not attending school in the CC area (below 18 years of age)	273
8.	No of girls not attending school in the CC area (below 18 years of age)	90
9.	No. of persons with disabilities in the CC area.	13 mental disability
	Specify the forms of disabilities	

	Socio-economic indicators:	
۱.	No. of persons receiving food aid in the CC area.	21
2.	No. of households with the following expenditures (Maloti per year)	0 –500: 1834
	in the CC area.	501 – 1000: 714
		Above 1000: 62
3.	Sources of income and the number of concerned households in the CC area	Trade: 84
		Formal employment: 3792
		Farming: 6288
		25 selling animals, 273 wool, 8 hawkers and farm products
1.	No. of people generating incomes from other sources in the CC area. Specify	Agric: Likhomo-Lihoai, Metjoli-eea-sesa, Potlakang Basotho,
		Tiisa-Mose Mosali, Pheellang Basotho, Iketsetseng,
5.	Names and types of associations within the CC area	Funeral Schemes: Ipopeng Matebele, Lerato Kopanang Basotho,
		Hauhelanang Sechaba, Ikahele Areka, Sepinare Mpatesheleng, Raohai
		Basotho, Ralijeng, Hare aheng Areka Liphofu, Lefikeng, Boithatelo,
		Kutloano ke lerato, Naleli-e-pela-khoeli, Thusang ka lerato, Patanang
		likoche, Ipopeng Bahlakoana, Poloko ea Ierato, Patanang Basotho
		Multipurpose: Siya Phampile Society, Tsela ea bophelo, Raohang Likocl

	Gender:	
1.	No. of female councilors in the CC area	7
2.	No. of male councilors in the CC area	4
3.	No. of CC staff.	Nthabiseng Nkatene - Community Council Secretary
		Karabo Mabuthile - Clerical Assistant
		Semanyela Maqeba - Accounts clerk
		Motsamai Ramohafa - Night watchman
		Maitumeleng Mokhothu - Cleaner
Source	e: CCS and Councilor	

■ THABANA MOKHELE F08 | FACT SHEET |

	Agricultural sector:	
1.	Number of households with agricultural plots in the CC area.	6288
2.	Average plot sizes in hectares (ha) in the CC area.	1.24 hectares
3.	No. of households having land titles (e.g. Form C lease) in the CC area.	1108
4.	Three main crops produced in the CC area.	Maize Beans Sorghum
5.	Three main livestock herded in the CC area.	Cattle • Sheep • Goats
6.	Size of public land (hectares of range land) within the CC area.	4994 hectares
7.	List the agricultural services providers available in the CC area	Government: Ministry of Agric & Food Security,
	(government and NGO's:)?	Mpharane Agric Resource Centre
		NGOs: CARE, TEBA, Caritus, UNICEF, Red Cross, World Vision
8.	What kind of agricultural projects are planned or under	Planned: Unity farming
	implementation in the CC area?	Under implementation: Block farming

	Health sector:	
1.	Three most prevalent diseases in the CC area	HIV/AIDS Diahorrea and coughs STIs
2.	Names of health centres in the CC area	Government: Mpharane Health Centre
		NGOs: none
3.	Longest and shortest distance to nearest Health centre (in hours or km)	18 km
4.	Names of villages whose access to health facilities is worst.	Ha Tepa, Matibi, Ha Ramatlali, Phohlokong, Ntširele, Pekenene,
	No. of people affected	Motho-o-sele, Ramosoeu, Nkone, Pakela, Makatseng, Mokhothu,
		Mahahaneng, Lithakaling, Chefa, Sehlabaneng, Motsekuoa, Matsoapong,
		Rathobei, Tšoeu, Ratšoeu, Matebeleng, Khanyane, Ralebakeng, Ntširele,
		Makutoaneng, Makhalong, Kopialena, Ralijeng, Lisene, Masita, Folatsane,
		Mahlalela, Moeletsi, Matšeo, Senekane, Belemane, Maqeba, Draaihuk,
		Tutulung, Kalakeng, Bokoro, Mahlelebe, Mothe, Mokunyane, Khoale,
		Seabata, Maboneng, Mosika, Thetela, Qoane, Rampeli, Mothetho,
		Ranyakane, Biane, Manakalali, Maqoala, Moshebi, (8565 People)
5.	Readiness of undergoing VCT (Voluntary Counseling and Testing)	• High* • Medium
	in the CC-area.	• Low
6.	Level of interest to get the results of the test in the CC area	• High* • Medium
	(Tick the appropriate situation).	• Low
7.	No. of people dependent on home based care in the CC area.	88
8.	No. of HIV and AIDS support groups in the CC area	46
9.	No. of households with toilets in the CC area	Water systems: none VIP: 410 Other types: 452
	N. W. S	
Soul	rce: Health Centre and Support Group	

THABANA MOKHELE F08 | FACT SHEET |

	Education sector:	
1.	Number of primary schools in the CC area	Government: 4 NGOs (e.g. churches): 12
		Private and individually owned: none
2.	Number of secondary schools in the CC area	Government: 1 NGOs (e.g. churches): None
		Private and individually owned: None
3.	Number of high schools in the CC area	Government: None NGOs (e.g. churches): 1
		Private and individually owned: None
4.	Estimated years of school attendance (not official years)in the CC area:	
	a) Primary school	7
	b) Secondary school	3
	c) High school	5
5.	No of school drop outs in the CC area:	
	c) Primary school	625
	d) Secondary school	23
	c) High school	7
6.	Names of farmers training centres (FTC's) in the CC area	none
7.	Names of other vocational training schools in the CC area.	none
	If available, specify type	
8.	No. of initiation schools in the CC area for the last year until present time	15
9.	No. of initiates in the CC area for the last year until present time	Males: 731 Females: None

	Water sector:	
1.	Number of households with access to piped water in the	• Public stand pipes: 3730 • Private: 25
	CC area (within 150m):	Hand pumps: none
2.	Number of wells in the CC area.	Permanent: 96 Perennial: 74
3.	Number of dams in the CC area. Indicate whether they	Communal: 9
	are natural or man-made.	Individual: 17
4.	No. of villages with existing water systems in the CC area	80
5.	Longest and shortest distance to nearest potable water point	300 metres
	(hours/kms) in the CC area.	
6.	Names of villages where supply of potable water is reliable and clean.	Ha Tepa, Matibi, Faskere, Ha Ramatlali, Phohlokong, Motho-o-sele,
	No. of households concerned	Ramosoeu, Nkone, Pakela, Makatseng, Lithakaling, Chefa, Lefikeng, Matsaur
		Mokolana, Masita, Mahlalela, Bokoro, Mahlelebe, Jim, Mosotho, Nkoboto,
		Patisa, Sehloho, Matsekeng, Khoale, Qoane, Rampeli, Moshebi, Mapuru.
7.	What kind of water supply projects are planned or under	Planned: Maintainance of waterpipes and extension of standpipes
	implementation in the CC area?	at Ha Bokoro, Pontšeng and Mahlalela.
		Under implementation: Maitainance of standpipes and tanks
8.	Which institutions are in charge of water supply in the CC area?	Rural Water Supply
	Are they locally represented?	Not represented

■ THABANA MOKHELE F08 | FACT SHEET |

	Roads sector:	
1.	Total kilometer of Tarred roads (i.e. national roads) in the CC area	none
2.	Names and lengths of existing roads maintained by DRR in the CC area	Gravel: Thaba-atsoeu – Mpharane Road about 26 Km
		Earth: none
3.	Longest and shortest distance (km) of villages to nearest "good" road.	10 Km and 1.5 metres
4.	Names of villages without road access in the CC area.	Ha Tepa, Matibi, Ramatlali, Phohlokong, Thaba-Lepapa, Sepinare, Ntširele
	No. of households concerned	(01), Pekenene, Motho-o-sele, Ramosoeu, Nkone, Pakela, Makatseng,
		Mokhothu, Nkone, Mokhothu, Pontšeng, Mahahaneng, Folatsane, Mahlalela
		Moeletsi, Mahlelebe, Mosotho, Matsekeng, Letlapeng, Mokunyane, Khoale,
		Seabata, Thetela, Rampeli, Biane, Manakalali, Moshebi, Mapuru, 'Mako
		Makhalaneng, Ntširele, Makutoaneng, Rankhala, Rantsekoane
5.	What kind of road projects are planned or under	Planned: Gravel road from Sehlabaneng to Ha Mokolana
	implementation in the CC area?	and Lefikeng to Ha Moloche
		Under implementation: Gravel Road from Ha Senekane to Ha Soere
6.	What are the transport infrastructure requirements in the CC area?	• Roads
		Intermediate means of Transport: - Footbridges
7.	Which Institutions are in charge of the Road Sector in the CC area?	DRR
	Are they locally represented?	Not represented

	Number of households with electricity connections in the CC area.	none	
•	(i.e. LEC connections)	none	
2.	Number of villages without electricity in the CC area.	4345	
3.	Number of households using solar energy in the CC area	Solar power. 174	Solar cookers and dryers: none
4.	Number of households using other energy sources in the CC area. Specify.	Generator. 61	
5.	Main sources of energy in the CC area	wood and paraffin	
6.	Which institutions are in charge of the electricity sectors in the CC-area?	None	
	Are they locally represented?		

	Communication sector:	
1.	No. of villages with landline telephone in the CC area.	None
	Specify number of households with connections	
2.	No. of villages with cell phone reception in the CC area	74
3.	. No. of villages with local TV reception in the CC area	none
4.	No. of villages with local radio reception in the CC area	94
5.	No. of villages with access to postal/mail services in the CC area	12
So	ource: Councilors	

Number of businesses in the CC area. Specify type	49 cafés 2 supermarkets
	5 public bars
Do they have access to specific market for their products?	They sell wool at Sekiring, pigs, chicken and eggs locally
Are there any financial institutions (e.g. banks, insurances and credit unions)	No
in the CC area? If yes, provide names and location.	

■ THABANA MOKHELE F08 | FACT SHEET |

1.	Number of security service providers in the CC area	Government (Police): • Mpharane Police Unit
	·	Private: none
2.	Number of crime prevention committees in the CC area	62
	<u>'</u>	
3.	Names of villages least covered by security services in the CC area.	Ha Kaphe, Mphena, Tepa, Matibi, Faskere, Ha Ramatlali, Phohlokong,
		Sekiring, Sepinare, Ntširele, Nomoro-one, Khanyane, Sekunyane, Lehlaken
		Taele, Khomo-ngoe, Ntsapi, Pekenene, Motho-o-sele, Ramosoeu, Nkone,
		Pakela, Makatseng, Mokhothu, Mahahaneng, Lithakaling, Chefa, Lefikeng,
		Matsaung, Mokolana, Sehlabaneng, Motsekuoa, Matsoapong, Rathobei,
		Tsoeu, Ratsoeu, Matebeleng, Khanyane, Ralebakeng, Lifateng, Ntširele,
		Makutoane, Makhalong, Kopialena, Ralijeng, Lisene, Masita, Folatsane,
		Mahlalela, Moeletsi, Matšeo, Senekane, Belemane, Maqeba, Draaihuk,
		Tutulung, Kalakeng, Bokoro, Mahlelebe, Mothe, Mosotho, Nkoboto, Sehloho
		Matsekeng, Nk'hu-nk'hu, Letlapeng, Mokunyane, Khoale, Rank'henk'hu,
		Khang-ka-khotso, Seabata, Maboneng, Mosika, Thetela, Qoane, Rampeli,
		Mothetho, Ranyakane, Biane, Manakalali, Maqoala, Moshebi,
1.	Common types of crime cases reported in the CC area	Common assault
5.	No. of stock stolen in the last year in the CC area	Cattle: none
		Horses: 4 • Donkeys:

1.	Names of rare, vulnerable & endangered species in the CC-area	Flora (plants): hloenya, moli, phefo, poone-ea-ltšoene, sehloko
1.	Names of fare, vulnerable & endangered species in the OO-area	
		Fauna (animals): None
2.	Names of areas of interest (that could be protected) within the council area	None
3.	Names of villages that are facing severe soil erosion in the CC-area.	Ha Kaphe, Matibi, Sepinare, Nomoro-one, Khomo-ngoe, Ntsapi,
		Phala, Tšese, Lithakaling, Chefa, Lefikeng, Mokolana, Sehlabaneng,
		Motsekuoa, Matsoapong, Rathobei, Tšoeu, Ratšoeu, Matebeleng,
		Khanyane, Ralebakeng, Ntširele, Makutoane, Makhalong, Senekane,
		Mothe, Mosotho, Nkoboto, Sehloho, Matsekeng, Letlapeng,
		Mokunyane, Khoale, Seabata, Maboneng, Rampeli.
4.	What are the causes for this severe soil erosion in the CC-area?	Over grazing, heavy rain and storm
	What are the projects existing, planned or under implementation for Natural	Existing: Tree plantation, building of dongas
5	Resource Management (e.g. tree planting, gully rehabilitation, rehabilitation	Ongoing: None
	of wetlands, soil erosion etc.) in the CC-area	Planned: Tree plantation, Building of dongas

Mohale's Hoek District Council Information Handbook 2009

QOBONG F09 | FACT SHEET |

QOBONG F09

	Population:	
1.	Total population of the community council (CC)	9324
2.	Male population in the CC area	4747
3.	Female population in the CC area	4577
4.	Youth population in the CC area (between 15 and 35 years)	Male: 1607
		Female: 1541
5.	Average population per village in the CC area	
6.	No. of births in the last year in the CC area	145
7.	No. of 5+ deaths in the last year in the CC area	111
8.	Under 5 deaths in the last year in the CC area	36

1.	No. of electoral divisions (EDs) in the CC area	11
2.	No. of villages in the CC area	83
3.	Names of villages in the CC area	Ha Sekhohola, Letlapeng, Ha Raseboko, Ha Kori, Ha Rabosiu, Ha Ralitšibana,
		Ha Maponyane, Boiketlo, Motelisoana, Makokeng, Thoteng, Lipeneng, Mokeke,
		Ha Matebesi, Mafika-lisiu, Mothaba, Lesokoaneng, Ha Ntebele, Qaqatu,
		Ha Moroko, Ha Motumi, Matlapaneng, Ha Machaba, Ha Piti, Ha Lesoli, Mokibe
		Matloko, Lichecheng, Ha Timpane, Sekolong, Lithababaneng, Ha Pokola,
		Ha Mokhaumpeli, Motse-Mocha, Ha Tihabeli, Mankune, Maloreng, Seshoane,
		Ha Lekhutsa, Tsuinyane, Tsebatalana, Isaka, Meso, Mama, Ha Maama,
		Ha Mokomihi, Mapemtseng, Namahule, Moreneng, Motalane, Lefikeng, Masale
		Tsoapolebolila, Maholong, Ha Mosaletsane, Seithati, Lierefeng, Ha Lepeli,
		Ha Sebili, Khubetsoana, Ha Ranyali, Ha Mahaha, Nohana, Mafikeng, Mahamon
		Tiping, Mokeke, Litšiloaaneng, Rhodesia, Thaba-Letau, Khakhane, Moreneng,
		Lerima, Lihloohong, Lefarung, Lekhalaneng, Try Hoek, Mangaung, Matsatseng.
4.	Estimated distance of CC centre from district town (km & travel time)	138 km 6 hrs 30 minutes
5.	Total area of community council (km²)	205.57 km ²

QOBONG F09 | FACT SHEET

QOBONG F09

	Social indicators:	
1.	Total No. of households in the CC area	2559
2.	Average number of persons per household in the CC area	12
	(Average household size)	
3.	No. of women headed households in the CC area	623
4.	No. of child headed households in the CC area	180
5.	No. of orphans in the CC area:	244
	a) Paternal orphans	420
	b) Maternal orphans	297
	c) Double orphans	193
6.	No. of vulnerable children in the CC area	257
7.	No. of boys not attending school in the CC area (below 18 years of age)	147
8.	No of girls not attending school in the CC area (below 18 years of age)	244
9.	No. of persons with disabilities in the CC area.	124 blindness, deaf, cripple, mute, mental-illnesses, boqhoala
	Specify the forms of disabilities	
Source	ee: Councilors	

	No. of persons receiving food aid in the CC area.	349
2.	No. of households with the following expenditures (Maloti per year)	0 – 500: 3092
	in the CC area.	501 – 1000: 1454
		Above 1000: 793
3.	Sources of income and the number of concerned households in the CC area	Trade: 42
		Formal employment: 89
		Farming: 2670
l.	No. of people generating incomes from other sources in the CC area. Specify	N/A
5.	Names and types of associations within the CC area	Support Groups Itjareng Basotho
		Ratanang Basotho
		Thusanang Basotho (Grocery)

QOBONG F09 | FACT SHEET

		Gender:	
	1.	No. of female councilors in the CC area	4
	2.	No. of male councilors in the CC area	7
;	3.	No. of CC staff. (Attach list and specify job titles)	'Mamokete Mochochoko - Clerical Assistant
			Sello Lerotholi - Messenger
			Lehana - Accounts Clerk
			Ntsaole Kotelo - Watchman
,	Sourc	e: Councilors	

	Agricultural sector:	
1.	Number of households with agricultural plots in the CC area.	1881
2.	Average plot sizes in hectares (ha) in the CC area.	12 hectares
3.	No. of households having Land Titles (e.g. Form C lease) in the CC area.	2586
4.	Three main crops produced in the CC area.	Maize Sorghum Beans
5.	Three main livestock herded in the CC area.	Cattle
6.	Size of public land (hectares of range land) within the CC area.	
7.	List the agricultural services providers available in the CC area	Government: Ministry of Agriculture
	(government and NGOs:)?	NGOs: SANREMP SERUMULA-MOVE
8.	What kind of agricultural projects are planned or under	Planned:
	implementation in the CC area?	Under implementation: Block farming
Sourc	e: Councilors and D.A.O. Mohale's Hoek	

QOBONG F09 | FACT SHEET

	Health sector:	
1.	Three most prevalent diseases in the CC area	HIV and AIDS TB Diarrhoea
2.	Names of health centres in the CC area	Government: Nohana Health Clinic
		NGOs:
3.	Longest and shortest distance to nearest Health centre (in hours or km)	
4.	Names of villages whose access to health facilities is worst.	Ha Kori, Ralitšibana, Ha Rabosiu, Ha Lekhutsa, Maloreng, Mankung,
	No. of people affected	Seshaing, Ha Lesoli, Mokibeng, Matlotlo, Lichecheng, Ha Motumi,
		Ha Machaba, Tsebatalana, Isaka, Tsuinyane, Biafa, Ha Meso, Thabaneng,
		Ha Maama, Ha Ranyali, Tsoapo le Bolila, Ha Sebili, Khubetsoana, Seithati,
		Lierefeng, Ha Lepeli, Ha Betsu, Tiping, Mahamong.
5.	Readiness of undergoing VCT (Voluntary Counseling and Testing)	• High • Medium√
	in the CC area.	• Low
6.	Level of interest to get the results of the test in the CC area	• High • Medium√
	(Tick the appropriate situation).	• Low
7.	No. of people dependent on home based care in the CC area.	
8.	No. of HIV and AIDS support groups in the CC area	
9.	No. of households with toilets in the CC area	Water Systems: N/A
		Other types:

■ QOBONG F09 | FACT SHEET ■

	Education sector:	
	Number of primary schools in the CC area	Government: 4 NGOs (e.g. churches): 10
		Private and individually owned: N/A
2.	Number of secondary schools in the CC area	Government: 3 NGOs (e.g. churches): 2
		Private and individually owned:
3.	Number of high schools in the CC area	Government: N/A NGOs (e.g. churches): N/A
		Private and individually owned: N/A
4.	Estimated years of school attendance (not official years)in the CC area:	
	a) Primary school	Seven years
	b) Secondary school	Three years
	c) High school	N/A
5.	No of school drop outs in the CC area:	N/A
	c) Primary school	
	d) Secondary school	
	c) High school	
6.	Names of farmers training centres (FTCs) in the CC-area	N/A
7.	Names of other vocational training schools in the CC area.	N/A
	If available, specify type	
8.	No. of initiation schools in the CC area for the last year until present time	6
9.	No. of initiates in the CC area for the last year until present time	Males: 246 Females: 74

QOBONG F09 | FACT SHEET

	Water sector:	
1.	Number of households with access to piped water in the	Public stand pipes: 272
	CC-area (within 150m):	Hand pumps: none
2.	Number of wells in the CC-area.	Permanent: 107 Perennial: 31
3.	Number of dams in the CC-area. Indicate whether they	Communal: 21
	are natural or man-made.	Individual: 9
4.	No. of villages with existing water systems in the CC-area	62
5.	Longest and shortest distance to nearest potable water point	1km 45 minutes
	(hours/kms) in the CC-area.	
6.	Names of villages where supply of potable water is reliable and clean:	Mangaung, Ha Lepeli, Ha Ranyali, Letsatseng Ha Betsu, Lebaleng,
	no. of households concerned	Nama u Lule, Materentseng, Tsibatalana, Isaka, Ha Tsuinyane, Mosikong,
		Ha Hlalele, Ha Lekhutsa, Ha Mokokoana, Ha Moroko, Mokeke, Lipeneng,
		Motse-Mocha, Ha Sekhohola.
7.	What kind of water supply projects are planned or under	Planned:
	implementation in the CC-area?	Under implementation:
8.	Which institutions are in charge of water supply in the CC-area?	Rural Water Supply
	Are they locally represented?	It is not locally represented

QOBONG F09 | FACT SHEET

4	Total kilomatra of tawad roada (i.a. national roada) in the OO	NIA
1.	Total kilometre of tarred roads (i.e. national roads) in the CC area	N/A
2.	Names and lengths of existing roads maintained by DRR in the CC area	Gravel:
		Earth:
3.	Longest and shortest distance (km) of villages to nearest "good" road.	5 km
4.	Names of villages without road access in the CC area.	Mangaung, Mahamong, Tiping, Khubetsoana, Ha Ranyali, Ha Seithati,
	No. of households concerned	Ha Lepeli, Ha Sebili, Tsoapo le Bolila, Ha Mosaletsane, Tsebatalana, Isaka
		Tsuinyane, Meso, Mama, Ha Lekhutsa, Seshaile, Ha Piti, Ha Machaba,
		Matlapaneng, Qaqatu, Ha Moroko, Ha Motumi, Mokeke, Ha Matebesi,
		Mafika-Lisiu, Mothaba, Beatu, Marabeng, Ha Sekhohola.
5.	What kind of road projects are planned or under	Planned: Letsolo la Iketsetse i.e Villagers united in constructing their roads.
	implementation in the CC area?	Under implementation: Maintenance of the main road (Gravel) from Ketane
		to Seaka Bridge.
6.	What are the transport infrastructure requirements in the CC area?	Intermediate means of Transport:
		- Footbridges
		- Walk-ways
7.	Which institutions are in charge of the road sector in the CC area?	DRR
	Are they locally represented?	It is not locally represented

	Energy sector:	
1.	Number of households with electricity connections in the CC area.	N/A
	(i.e. LEC connections)	
2.	Number of villages without electricity in the CC area.	N/A
3.	Number of households using solar energy in the CC area	Solar power: Solar cookers and dryers:
4.	Number of households using other energy sources in the CC area. Specify.	N/A
5.	Main sources of energy in the CC area	Wood
6.	Which institutions are in charge of the electricity sectors in the CC area?	N/A
	Are they locally represented?	
Sour	ce: Councilor	

	No. of villages with landline telephone in the CC area.	N/A
	Specify number of households with connections	
2.	No. of villages with cell phone reception in the CC area	6
3.	No. of villages with local TV reception in the CC area	N/A
1 .	No. of villages with local radio reception in the CC area	76 • Radio Lesotho • Mo-Afrika F.M.
j.	No. of villages with access to postal/mail services in the CC area	

	Number of businesses in the CC area. Specify type	17 cafes 5 mills
		1 restaurant 1 supermarket
2.	Do they have access to specific market for their products?	N/A
3.	Are there any financial institutions (e.g. banks, insurances and credit unions)	N/A
	in the CC area? If yes, provide names and location.	

	Number of security service providers in the CC area	Government (Police): Ketane Police Station
		Private:
	Number of crime prevention committees in the CC area	17
3.	Names of villages least covered by security services in the CC area.	Mangaung, Tiping, Mahamong, Ha Maama, Tšibalatana, Isaka,
		Tsuinyane, Matlapaneng, Ha Machaba, Ha Piti, Mokeke, Ha Matebesi,
		Mafika-Lisiu, Mothaba, Lesokoaneng, Ha Ntebele, Ha-Sekhohola,
		Letlapeng, Ha Kori, Ha Rabosiu.
1.	Common types of crime cases reported in the CC area	Violence and theft
5.	No. of stock stolen in the last year in the CC area	Cattle: 52 • Sheep: 23 • Goats: 5 • Horses: 0 • Donkeys: 0

	Environment sector:	
1.	Names of rare, vulnerable & endangered species in the CC area	Flora (plants): hloenya, sehloko, qobo, lesoko, 'moli, sefothafotha,
		poho-tšehla, kuena, lekhala, khoara, khomo ea balisa.
		Fauna (animals): 'mutla, lipela, matsa, thlolo, mochalla.
2.	Names of areas of interest (that could be protected) within the council area	San caves and their paintings
		Tsullung Ha Bosiu
3.	Names of villages that are facing severe soil erosion in the CC area.	Ha Kori, Ha Ralitsibana, Ha Raseboko, Ha Sethobane, Boiketlo,
		Ha Maponyane, Ha Moroko, Ha Machaba, Lichecheng, Tsuinyane, Biafa,
		Khoathing, Boitelo, Ha Nyape, Khoathing, Materentseng, Ha Mokoinihi,
		Tsoapo le Bolila, Khubetsoana, Majapereng, Mafikeng, Moeaneng.
4.	What are the causes for this severe soil erosion in the CC area?	Overgrazing
		Heavy-Rainfalls
5	What are the projects existing, planned or under implementation for natural	Existing:
	resource management (e.g. tree planting, gully rehabilitation, rehabilitation of	Ongoing: • Forestry or Tree-planting • Building of Water-Tanks
	wetlands, and soil erosion) in the CC area	Block-Farming Prevention of soil rrosion by building blocks
		Planned: • Grass planting • Building of VIP Toilets
Cours	ce: Councillors	

QHOOBENG F10

Population:	
Total population of the community council (CC)	7919
2. Male population in the CC area	4187
3. Female population in the CC area	3732
4. Youth population in the CC area (between 15 and 35 years)	Male: 1243
	Female: 1582
5. Average population per village in the CC area	128
6. No. of births in the last year in the CC area	150
7. No. of 5+ deaths in the last year in the CC area	15
8. Under 5 deaths in the last year in the CC area	10
Source: Councilors and Chiefs	

. No. of electoral divisions (EDs) in the CC area	9
No. of villages in the CC area	62
Names of villages in the CC area (to be attached)	Ha Oetsi, Hukustata, Ha Oetsi Masaleng, Thaba- Bosiu, Ha Hlalele, Ha Molobeli,
	Selomong Ha Hlalele, Lekhalong Ha Masiba, Ha Rampoti, Ha Tlokofa, Ha Motseki,
	Khubetsoana Sekolong, Ha Sello Sepolo, Ha Makhoana, Letlapeng Ha Mpache,
	Motse-mocha Ha Mpheleki, Ha Setofolo Qhobeng, Ha Jane Tjotjo, Ha Serokolo,
	Malachamela, Poriki Qhobeng, Ha Sibi-Sibi Majapereng, Litlhabela, Thaba-Sekoka,
	Ha Selaelae, Ketanyane Ha Mothibi, Koung Ha Motlatsi, Marotobolong, Mehloling,
	Ha Tsumane, Ha Raboea, Tsitsa, Ketanyane Ha Pontšo, Poriki Ketanyane, Letlapeng
	Ketanyane, Lekhalong Ha Pitikoane, Ha Simone Ha Hlalele, Ha Kotsoana, Ha Nthama
	Ha Ralekhoasa, Ha Rantoetsi, Ha Teleki, Ha khojane, Ha Tau, Qhoobeng Ha Letsie,
	Ha Polile, Ha Qoboko, Ha Tiehi, Phuthing, Likoaeng, Ha Ramakholela, Matsatseng
	Ha Ntjanyana, Sentelina Ha Lekitla, Ha Mokoara, Ha Makatla, Ha Ntjanyana,
	Ha Nompilo, Ha Rangoajane Bolometsa, Sekhoko, Matsatseng Ha Lefuma,
	Koting-sa-Matsa, Ha Mocheko Mabilikoe.
. Estimated distance of CC centre from district town (km & trav	vel time) 174 km / 8hrs
i. Total Area of Community council (km²)	7409km2

QHOOBENG F10 | FACT SHEET

	Social indicators:	
1.	Total No. of households in the CC area	1066
2.	Average number of persons per household in the CC area	4-7
	(Average household size)	
3.	No. of women headed households in the CC area	324
4.	No. of child headed households in the CC area	37
5.	No. of orphans in the C area:	
	a) Paternal orphans	128
	b) Maternal orphans	259
	c) Double orphans	113
6.	No. of vulnerable children in the CC area	329
7.	No. of boys not attending school in the CC area (below 18 years of age)	75
8.	No of girls not attending school in the CC area (below 18 years of age)	124
9.	No. of persons with disabilities in the CC area.	149
	Specify the forms of disabilities	

	Socio-economic indicators:	
1.	No. of persons receiving food aid in the CC area.	92
2.	No. of households with the following expenditures (Maloti per year)	0 - M500 : 225
	in the CC area.	M501 - M1000 : 406
		M1000 and above: 435
3.	Sources of income and the number of concerned households in the CC area	Trade: 43
		Formal Employement: 410
		Farming: 212
4.	No. of people generating incomes from other sources in the CC area. Specify	None
5.	Names and types of associations within the CC area	Khakhathane Six villages Grower Association, Elelloang HIV Support
		Group, Lesaka la Kopanelo, Ikopanyenng Buria Society, Itjareng
		Basiea, Ikopanyeng Leseli and Kotsoana Opharnage
Source	ze: Councilors	

	Gender:	
1.	No. of female councilors in the CC area	5
2.	No. of male councilors in the CC area	3
3.	No. of CC staff. (Attach list and specify job titles)	Mrs. Theresia Mphakoana - Community Council Secretary
		Mr. Mathealira Sobane - Clerical Assistant
		Mr. Hareteke Mphasi - Accountant Clerk
		Mrs. Nthateng Phafuli - Cleaner
		Mr. Lereng Mosia - Messenger
		Mr Tšeliso Lehata - Watchmam
ourc	e: Councilors and Council Office	

	Agricultural sector:	
1.	Number of households with agricultural plots in the CC area.	1806
2.	Average plot sizes in hectares (ha) in the CC area.	4.3
3.	No. of households having land titles (e.g. Form C lease) in the CC area.	None
4.	Three main crops produced in the CC area.	Highlands: wheat, peas and lucern hay
		Lowlands: maize, sorghum and beans
5.	Three main livestock herded in the CC area.	Cattle
6.	Size of public land (hectares of range land) within the CC area.	6.079
7.	List the agricultural services providers available in the CC area	Government: Ministry of Agriculture
	(government and NGOs:)?	NGOs:
8.	What kind of agricultural projects are planned or under	Planned: Tree planting
	implementation in the CC area?	Under implementation:

QHOOBENG F10 | FACT SHEET I

1.	Three most prevalent diseases in the CC area	HIV/AIDS T.B Diarrhoea
2.	Names of health centres in the CC area	Government: • Mobile Doctors and Mobile Clinic • Nohana Clinic (Ketane
		NGOs:
3.	Longest and shortest distance to nearest Health centre (in hours or km)	Shortest: 11Km/6hours Longest: 32 Km/2days
4.	Names of villages whose access to health facilities is worst.	Ha Oetsi, Hukustata, Ha Oetsi Masaleng, Thaba- Bosiu, Ha Hlalele,
	No. of people affected	Ha Molobeli, Selomong Ha Hlalele, Lekhalong Ha Masiba, Ha Rampoti,
		Ha Tlokofa, Ha Motseki, Khubetsoans Sekolong, Ha Sello Sepolo,
		Ha Makhoana, Letlapeng Ha Mpache, Motse-mocha Ha Mpheleki,
		Ha Setofolo Qhobeng, Ha Jane Tjotjo, Ha Serokolo, Malachamela,
		Poriki Qhobeng, Ha Sibi- Sibi Majapereng, Litlhabela, Thaba- Sekoka,
		Ha Selaelae, Ketanyane Ha Mothibi, Koung Ha Motlatsi, Marotobolong,
		Mehloling, Ha Tsumane, Ha Raboea, Tsitsa, Ketanyane Ha Pontšo,
		Poriki Ketanyane, Letlapeng Ketanyane, Lekhalong Ha Pitikoane,
		Ha Simone Ha Hlalele, Ha Kotsoana, Ha Nthamae, Ha Ralekhoasa,
		Ha Rantoetsi, Ha Teleki, Ha khojane, Ha Tau, Qhoobeng Ha Letsie,
		Ha Polile, Ha Qoboko, Ha Tiehi, Phuthing, Likoaeng, Ha Ramakholela,
		Matsatseng Ha Ntjanyana, Sentelina Ha Lekitla, Ha Mokoara,
		Ha Makatla, Ha Ntjanyana, Ha Nompilo, Ha Rangoajane Bolometsa,
		Sekhoko, Matsatseng Ha Lefuma, Koting-sa-Matsa, Ha Mocheko Mabiliko
5.	Readiness of undergoing VCT (Voluntary Counseling and Testing)	• High
	in the CC area.	
6.	Level of interest to get the results of the test in the CC area	• High
	(Tick the appropriate situation).	
7.	No. of people dependent on home based care in the CC area.	75
8.	No. of HIV and AIDS support groups in the CC area	7
9.	No. of households with toilets in the CC area	Water Systems: None VIP: 4 Other types:

1.	Number of primary schools in the CC area	Government: 1 NGOs (e.g. churches): 10
		Private and individually owned: none
2.	Number of secondary schools in the CC area	Government: none NGOs (e.g. churches): none
		Private and individually owned:
3.	Number of high schools in the CC area	Government: none NGOs (e.g. churches): none
		Private and individually owned: none
4.	Estimated years of school attendance (not official years)in the CC area:	
	a) Primary school	7-9
	b) Secondary school	0
	c) High school	0
5.	No of school drop outs in the CC area:	144
	c) Primary school	0
	d) Secondary school	0
	c) High School	
6.	Names of farmers training centres (FTCs) in the CC area	None
7.	Names of other vocational training schools in the CC area.	None
	If available, specify type.	
8.	No. of initiation schools in the CC area for the last year until present time	11
9.	No. of initiates in the CC area for the last year until present time	Males: 186 Females: 112

QHOOBENG F10 | FACT SHEET **| | |**

	Months of households with several to already out of the	
1.	Number of households with access to piped water in the	• Public stand pipes: 73 • Private: 0
	CC area (within 150m).	• Hand pumps: 0
2.	Number of wells in the CC area.	Permanent: 13 Perennial: 0
3.	Number of dams in the CC area. Indicate whether they	Communal: 0
	are natural or man-made.	Individual: 0
4.	No. of villages with existing water systems in the CC area	5
5.	Longest and shortest distance to nearest potable water point	Shortest: 5 km/ 30 min
	(hours/kms) in the CC area.	Longest: 26 km/ 4 hrs
6.	Names of villages where supply of potable water is reliable and clean:	Ha Oetsi, Hukustata, Ha Oetsi Masaleng, Thaba- Bosiu, Ha Hlalele, Ha Molobe
	no. of households concerned	Selomong Ha Hlalele, Lekhalong Ha Masiba, Ha Rampoti, Ha Tlokofa,
		Ha Motseki, Khubetsoans Sekolong, Ha Sello Sepolo, Ha Makhoana,
		Letlapeng Ha Mpache, Motse- Mocha Ha Mpheleki, Ha Setofolo Qhobeng,
		Ha Jane Tjotjo, Ha Serokolo, Malachamela, Poriki Qhobeng, Ha Sibi-Sibi Ma-
		japereng, Litlhabela, Thaba- Sekoka, Ha Selaelae, Ketanyane Ha Mothibi, Kou
		Ha Motlatsi, Marotobolong, Mehloling, Ha Tsumane, Ha Raboea, Tsitsa,
		Ketanyane Ha Pontšo, Poriki Ketanyane, Letlapeng Ketanyane, Lekhalong Ha
		Pitikoane, Ha Simone Ha Hlalele, Ha Nthamae, Ha Ralekhoasa, Ha Rantoetsi,
		Ha Teleki, Ha khojane, Ha Tau, Qhoobeng Ha Letsie, Ha Polile, Ha Qoboko,
		Ha Tiehi, Phuthing, Likoaeng, Ha Ramakholela, Matsatseng Ha Ntjanyana,
		Sentelina Ha Lekitla, Ha Mokoara, Ha Makatla, Ha Ntjanyana, Ha Nompilo,
		Koting-Sa-Matsa. 986 hh
7.	What kind of water supply projects are planned or under	Planned: Installation of water pipes at Ha Nthamaha and Ha Tau Villages.
	implementation in the CC area?	Under implementation: Public Pipes at Khakhathane and Ha Matabane
		Primary School.
8.	Which institutions are in charge of water supply in the CC area?	Millinium Goal Challenge (Not represented)
	Are they locally represented?	Rural Water Supply (Not represented)
		Ministry of Local Government (Represented)

	Roads sector:	
1.	Total kilometre of tarred roads (i.e. national roads) in the CC area	Kotsoana to Rantoetsi 11 km
2.	Names and lengths of existing roads maintained by DRR in the CC area	Gravel: Phamong to Rantoetsi 162 km
		Earth: Nthamaha-Tau 5 km
3.	Longest and shortest distance (km) of villages to nearest "good" road.	Shortest: 16 meters/ 2 min Longest: 72 km /1 day
4.	Names of villages without road access in the CC area.	Ha Oetsi, Hukustata, Ha Oetsi Masaleng, Thaba- Bosiu, Ha Hlalele,
	No. of households concerned	Ha Molobeli, Selomong Ha Hlalele, Lekhalong Ha Masiba, Ha Rampoti,
		Ha Tlokofa, Ha Motseki, Khubetsoana Sekolong, Ha Sello Sepolo, Ha
		Makhoana, Letlapeng Ha Mpache, Motse-mocha Ha Mpheleki, Ha Setofolo
		Qhobeng, Ha Jane Tjotjo, Ha Serokolo, Malachamela, Poriki Qhobeng,
		Ha Sibi- Sibi Majapereng, Litlhabela, Thaba-Sekoka, Ha Selaelae, Ketanyane
		Ha Mothibi, Koung Ha Motlatsi, Marotobolong, Mehloling, Ha Tsumane,
		Ha Raboea, Tsitsa, Ketanyane Ha Pontšo, Poriki Ketanyane, Letlapeng
		Ketanyane, Lekhalong Ha Pitikoane, Ha Simone Ha Hlalele, Ha Ralekhoasa
		Ha Teleki, Ha khojane, Qhoobeng Ha Letsie, Ha Polile, Ha Qoboko, Ha Tiehi
		Phuthing, Likoaeng, Ha Ramakholela, Matsatseng Ha Ntjanyana, Sentelina
		Ha Lekitla, Ha Mokoara, Ha Makatla, Ha Ntjanyana, Ha Nompilo,
		Ha Rangoajane Bolometsa, Sekhoko, Matsatseng Ha Lefuma,
		Koting-sa-Matsa, Ha Mocheko Mabilikoe. 1012hh
5.	What kind of road projects are planned or under	Planned: • Ketane to Qhobeng (Rantoetsi)
	implementation in the CC area?	Ketane to Ribaneng 35 km
		Under implementation: • Nthamaha-Tau Road 5 km
6.	What are the transport infrastructure requirements in the CC area?	Roads Air Strips
		Intermediate means of transport:
		- Footbridges
		- Walk-ways
7.	Which Institutions are in charge of the road sector in the CC area?	Ministry of Local Government (Represented)
	Are they locally represented?	Mellinium Goal Challenge (Not represented)
		Department of Rural Roads (Not represented)

	Energy sector:	
1.	Number of households with electricity connections in the CC area.	none
	(i.e. LEC connections)	
2.	Number of villages without electricity in the CC area.	62
3.	Number of households using solar energy in the CC area	Solar power: 54 Solar cookers and dryers: 0
4.	Number of households using other energy sources in the CC-area. Specify.	Generators: 4
5.	Main sources of energy in the CC-area	firewood, cow dung, paraffin, gas
6.	Which institutions are in charge of the electricity sectors in the CC area?	LEC (Not represented)
	Are they locally represented?	

	Communication sector:		
1.	No. of villages with landline telephone in the CC area:	none	
	specify number of households with connections		
2.	No. of villages with cell phone reception in the CC area	none	
3.	No. of villages with local TV reception in the CC area	none	
4.	No. of villages with local radio reception in the CC area	62	
5.	No. of villages with access to postal/mail services in the CC area	none	
Cour	ce: Councilors		-

	Trade and commerce sector:	
1.	Number of businesses in the CC area. Specify type	1 tarvern 4 cafés
		2 mills 2 taxis
2.	Do they have access to specific market for their products?	No
3.	Are there any financial institutions (e.g. banks, insurances and credit unions)	No
	in the CC area? If yes, provide names and location.	
Source	e: Councilor	

	Number of security service providers in the CC area	Government (Police): None
		Ketane Police Private: None
).	Number of crime prevention committees in the CC area	35
3.	Names of villages least covered by security services in the CC area.	Ha Oetsi, Hukustata, Ha Oetsi Masaleng, Thaba- Bosiu, Ha Hlalele,
		Ha Molobeli, Selomong Ha Hlalele, Lekhalong Ha Masiba, Ha Rampoti,
		Ha Tlokofa, Ha Motseki, Khubetsoans Sekolong, Ha Sello Sepolo,
		Ha Makhoana, Letlapeng Ha Mpache, Motse-mocha Ha Mpheleki,
		Ha Setofolo Qhobeng, Ha Jane Tjotjo, Ha Serokolo, Malachamela,
		Poriki Qhobeng, Ha Sibi-Sibi Majapereng, Litlhabela, Thaba-Sekoka,
		Ha Selaelae, Ketanyane Ha Mothibi, Koung Ha Motlatsi, Marotobolong,
		Mehloling, Ha Tsumane, Ha Raboea, Tsitsa, Ketanyane Ha Pontšo,
		Poriki Ketanyane, Letlapeng Ketanyane, Lekhalong Ha Pitikoane,
		Ha Simone Ha Hlalele, Ha Kotsoana, Ha Nthamae, Ha Ralekhoasa,
		Ha Rantoetsi, Ha Teleki, Ha khojane, Ha Tau, Qhoobeng Ha Letsie, Ha Poli
		Ha Qoboko, Ha Tiehi, Phuthing, Likoaeng, Ha Ramakholela, Matsatseng Ha
		Ntjanyana, Sentelina Ha Lekitla, Ha Mokoara, Ha Makatla, Ha Ntjanyana,
		Ha Nompilo, Ha Rangoajane Bolometsa, Sekhoko, Matsatseng Ha Lefuma,
		Koting-sa-Matsa, Ha Mocheko Mabilikoe
	Common types of crime cases reported in the CC area	• witchcraft •stock theft • rape
	No. of stock stolen in the last year in the CC area	Cattle: 0 • Sheep: 40 • Goats: 9
		Horses: 9 • Donkeys: 0

■ QHOOBENG F10 | FACT SHEET ■

	Names of rare, vulnerable and endangered species in the CC area	Flora (plants): Liremo, Mohlomo, Qokoa, Lekhala kharetsana
		Fauna (animals): Matsa, Lits'oene, Phokojoe, 'Mutla
<u>.</u>	Names of areas of interest (that could be protected) within the council area	Mokhoabo Khohlong Ha Letsie
		Lekhala kharetsana Ha Oetsi
		Lihlohong Waterfall Ha Nthamaha
3.	Names of villages that are facing severe soil erosion in the CC area.	Ha Kotsoana, Ha Nthamae, Ha Rantoetsi, Ha Motseki, Ha Serokola,
		Ha Oetsi, Ha Nompilo, Malachamela, Ha Hlalele.
4.	What are the causes for this severe soil erosion in the CC area?	Burning of grass
		Ploughing in wrong direction
5	What are the projects existing, planned or under implementation for natural	Existing: Tree Planting at Khubetsoana Sekolong, Ha Masiba,
	resource management (e.g. tree planting, gully rehabilitation, rehabilitation of	Ha Rampoti and Ha Sepolo
	wetlands and soil erosion) in the CC area	Ongoing: None
		Planned: • Irrigation Project at Ha Nthamaha, Kotsoana,
		Ralekhoasa, Teleki and Khojane · Joint crop growing

SEROTO F11

	Population:	
1.	Total population of the community council (CC)	7836
2.	Male population in the CC area	
3.	Female population in the CC area	
4.	Youth population in the CC area (between 15 and 35 years)	Male:
		Female:
5.	Average population per village in the CC area (to be filled later)	
6.	No. of births in the last year in the CC area	141
7.	No. of 5+ deaths in the last year in the CC area	92
8.	Under 5 deaths in the last year in the CC area	38
Sou	rce: Councilor and Chief	

	CC Profile:	
1.	No. of electoral divisions (EDs) in the CC area	11
2.	No. of villages in the CC area	87
3.	Names of villages in the CC area (to be attached)	
4.	Estimated distance of CC centre from district town (in km and travel time)	166 km
5.	Total area of community council (km²)	313.84 km²

SEROTO F11 | FACT SHEET

1.	Total No. of households in the CC area	0440
		3119
2.	Average number of persons per household in the CC area	6
	(Average household size)	
3.	No. of women headed households in the CC area	389
4.	No. of child headed households in the CC area	95
5.	No. of orphans in the CC area:	
	a) Paternal orphans	582
	b) Maternal orphans	161
	c) Double orphans	210
6.	No. of vulnerable children in the CC area	295
7.	No. of boys not attending school in the CC area (below 18 years of age)	210
8.	No of girls not attending school in the CC area (below 18 years of age)	10
9.	No. of persons with disabilities in the CC-area.	103 • Mental • Hearing • Sight
	Specify the forms of disabilities	Paralysis Speaking

	Socio-economic indicators:	
1.	No. of persons receiving food aid in the CC area.	1437
2.	No. of households with the following expenditures (Maloti per year)	0 – 500:
	in the CC area:	501 – 1000:
		Above 1000:
3.	Sources of income and the number of concerned households in the CC area	Trade:
		Formal employment:
		Farming:
4.	No. of people generating incomes from other sources in the CC area. Specify	15 Smearing houses
5.	Names and types of associations within the CC area	Mpate Sheleng Funeral
		• Lepeto lihoai Jehova ke molisa oa ka • U kanketsang ha e hahe motse
		Thusanang Basotho Ikopanyeng Basotho
Source	ee: Councilor	

	Gender:		
1.	No. of female councilors in the CC area	4	
2.	No. of male councilors in the CC area	7	
3.	No. of CC staf. (Attach list and specify job titles)		

	Agricultural sector:	
1.	Number of households with agricultural plots in the CC area.	2618
2.	Average plot sizes in hectares (ha) in the CC area.	1.21 hectares
3.	No. of households having land titles (e.g. Form C lease) in the CC area.	408
4.	Three main crops produced in the CC area.	Sorghum
		• Beans
5.	Three main livestock herded in the CC area.	Cows • Sheep • Horses
6.	Size of public land (hectares of range land) within the CC area.	
7.	List the agricultural services providers available in the CC area	Government: Ministry of Agric
	(government and NGOs:)?	NGOs: • Serumula • MOVE
8.	What kind of agricultural projects are planned or under	Planned: • Block farming • Potato planting • Vegetable planting
	implementation in the CC area?	Under implementation: • Mantloane

SEROTO F11 | FACT SHEET |

1.	Three most prevalent diseases in the CC area	HIV/AIDS T.B Diarrhoea
2.	Names of health centres in the CC area	Government: •
		NGOs: Serumula
3.	Longest and shortest distance to nearest Health centre (in hours or km)	2 km to 21km
4.	Names of villages whose access to health facilities is worst.	
	No. of people affected	
5.	Readiness of undergoing VCT (Voluntary Counseling and Testing)	· High · Medium
	in the CC area.	• Low
6.	Level of interest to get the results of the test in the CC area	· High · Medium
	(Tick the appropriate situation).	• Low
7.	No. of people dependent on home based care in the CC area.	324
8.	No. of HIV and AIDS support groups in the CC area	61
9.	No. of households with toilets in the CC area	Water Systems: VIP: 140 Other types: 160

1.	Education sector: Number of primary schools in the CC area	Coverament AICOs (e.g. ehurehee): 14
1.	Number of primary scrioors in the CC area	Government: NGOs (e.g. churches): 14
		Private and individually owned:
2.	Number of secondary schools in the CC area	Government: NGOs (e.g. churches):
		Private and individually owned:
3.	Number of high schools in the CC area	Government: NGOs (e.g. churches):
		Private and individually owned:
4.	Estimated years of school attendance (not official years)in the CC area:	
	a) Primary school	7
	b) Secondary school	
	c) High school	
5.	No of school drop outs in the CC area:	
	c) Primary school	200
	d) Secondary school	
	c) High school	
6.	Names of farmers training centres (FTCs) in the CC-area	
7.	Names of other vocational training schools in the CC-area.	
	If available, specify type	
8.	No. of initiation schools in the CC area for the last year until present time	11
9.	No. of initiates in the CC area for the last year until present time	Males: 290 Females: 58

SEROTO F11 | FACT SHEET |

١.	Number of households with access to piped water in the	Public stand pipes: 1047
	CC area (within 150 m).	• Hand pumps:
2.	Number of wells in the CC-area.	Permanent: 75 Perennial: 24
3.	Number of dams in the CC area. Indicate whether they	Communal: 1
	are natural or man-made.	Individual:
4.	No. of villages with existing water systems in the CC area	10
5.	Longest and shortest distance to nearest potable water point	5 min to 3hrs
	(hours/kms) in the CC area.	
ô.	Names of villages where supply of potable water is reliable and clean.	
	No. of households concerned	
7.	What kind of water supply projects are planned or under	Planned: Piped systems.
	implementation in the CC area?	Under implementation:
		Millinium Goal Challenge (Not represented)
3.	Which institutions are in charge of water supply in the CC area?	Rural Water Supply
	Are they locally represented?	No

	Total kilometre of tarred roads (i.e. national roads) in the CC area	
2.	Names and lengths of existing roads maintained by DRR in the CC area	Gravel:
		Earth:
3.	Longest and shortest distance (km) of villages to nearest "good" road.	0 km to 16 km
4.	Names of villages without road access in the CC area.	
	No. of households concerned	
5.	What kind of road projects are planned or under	Planned: Gravel
	implementation in the CC area?	Under implementation: Earth
	What are the transport infrastructure requirements in the CC area?	• Roads • Boats
6.		Air Strips
		Intermediate means of Transport: - Footbridges - Walk-ways
7.	Which Institutions are in charge of the Road Sector in the CC area?	DRR
	Are they locally represented?	No

 Number of households with electricity connections in the CC area. (i.e. LEC connections) Number of villages without electricity in the CC area. Number of households using solar energy in the CC area. Solar power: 93 Solar cookers and dryers: Number of households using other energy sources in the CC-area. Specify Main sources of energy in the CC area. Wood Which institutions are in charge of the electricity sectors in the CC area? Are they locally represented? 		Energy sector:	
 Number of villages without electricity in the CC area. Number of households using solar energy in the CC area. Solar power: 93 Solar cookers and dryers: Number of households using other energy sources in the CC-area. Specify Main sources of energy in the CC area. Whod Which institutions are in charge of the electricity sectors in the CC area? 	1.	Number of households with electricity connections in the CC area.	
3. Number of households using solar energy in the CC area Solar power: 93 Solar cookers and dryers: 4. Number of households using other energy sources in the CC-area. Specify 5. Main sources of energy in the CC area Wood 6. Which institutions are in charge of the electricity sectors in the CC area?		(i.e. LEC connections)	
 4. Number of households using other energy sources in the CC-area. Specify 5. Main sources of energy in the CC area Wood 6. Which institutions are in charge of the electricity sectors in the CC area? 	2.	Number of villages without electricity in the CC area.	87
5. Main sources of energy in the CC area Wood 6. Which institutions are in charge of the electricity sectors in the CC area?	3.	Number of households using solar energy in the CC area	Solar power: 93 Solar cookers and dryers:
6. Which institutions are in charge of the electricity sectors in the CC area?	4.	Number of households using other energy sources in the CC-area. Specify	
· · ·	5.	Main sources of energy in the CC area	Wood
Are they locally represented?	6.	Which institutions are in charge of the electricity sectors in the CC area?	
, , , ,		Are they locally represented?	

SEROTO F11 | FACT SHEET

	Communication sector:		
1.	No. of villages with landline telephone in the CC area.	0	
	Specify number of households with connections		
2.	No. of villages with cell phone reception in the CC area	0	
3.	No. of villages with local TV reception in the CC area	0	
4.	No. of villages with local radio reception in the CC area	37	
5.	No. of villages with access to postal/mail services in the CC area	4	
	ce: Councilor		

	Trade and commerce sector:	
1.	Number of Businesses in the CC area. Specify type	62 shops
2.	Do they have access to specific market for their products?	
3.	Are there any financial institutions (e.g. banks, insurances and credit unions)	No
	in the CC area? If yes, provide names and location.	No
Sourc	ce: Councilor	

	Security sector:	
1.	Number of security service providers in the CC area	Government (Police):
		Private: 1
2.	Number of crime prevention committees in the CC area	84
3.	Names of villages least covered by security services in the CC area.	
4.	Common types of crime cases reported in the CC area	Mugging • Sexual Abuse
5.	No. of stock stolen in the last year in the CC area	Theft • Fights
		Cattle: • Sheep: 3
		Goats: • Horses:
		Donkeys:
0		-
Sour	ce: Counsellors	

	Environment sector:	
1.	Names of rare, vulnerable and endangered species in the CC area	Flora (plants): traditional medicine, khoara, boleba, kharetsoane,
		khomo ea balisa, sesepa sa linooa
		Fauna (animals): rabbits, pela, tlholo, porcupine, mochalla
2.	Names of areas of interest (that could be protected) within the council area	Litšoeneng, Lehaha la Hloahloa, Lehaha la Qhaba, Ketane Falls
3.	Names of villages that are facing severe soil erosion in the CC area.	All villages
4.	What are the causes for this severe soil erosion in the CC area?	overgrazing and heavy rains
5	What are the projects existing, planned or under implementation for natural	Existing: Tree planting , gully rehabilitation
	resource management (e.g. tree planting, gully rehabilitation, rehabilitation	Ongoing:
	of wetlands and soil erosion) in the CC area	Planned: Soil erosion prevention, tree planting, community dam

LIKHUTLOANENG F12 | FACT SHEET

LIKHUTLOANENG F12

	Population:	
1.	Total population of the community council (CC)	11610
2.	Male population in the CC area	4396
3.	Female population in the CC area	7214
4.	Youth population in the CC area (between 15 and 35 years)	Male: 775 Councillors
		Female: 1057 Councillors
5.	Average population per village in the CC area (to be filled later)	50 – 200
6.	No. of births in the last year in the CC area	287
7.	No. of 5+ deaths in the last year in the CC area	189
8.	Under 5 deaths in the last year in the CC area	111
Source	ee: Councilor and Chief	

	CC Profile:	
1.	No. of electoral divisions (EDs) in the CC area	9
2.	No. of villages in the CC area	85
3.	Names of villages in the CC area	Lithakong, Ha Tsie, Lekhalaneng, Sekhutlong, Ramokhele, Moreneng, Litooaner
		Makhalong, Batula, Sekhoneng, Thotaneng, Lepekola, Leronti, Titimisi, Nkonyar
		Moeling, Tsenekeng, Sello Ngoana-ntloana, Ha Matitimisi, Ha Melane, Ha Sello,
		Ha Nkesi, Ha Tšiu, Ha Sekoli Qapane, Likhutloaneng, Matholoane, Makholeng,
		Nkoebe Malefetsane, Liphamoleng, Mothibane, Molise, Mokhele, Mokopu,
		Mokutoane, Luka, Mokhosi, Khosi, Bocheko Moeling, Sekhutlong, Mosaleng,
		Senyaka, Saferi, Motsoane Koung, Tota, Khojoane, Molefane, Isao,
		Ha Ramalefane, Ha Ntaoanea, Ha Ntja, Ha Mafona, Ha Makoae, Ha Mohlokolo,
		Likoepereng, Boithatelo, Ha Mahike, Sefateng, Likhutloaneng, Ha Elia, Ha Rale
		Ha Lesuoa, Ha Setene, Motse-mocha, Ha Molato, Ha Letlatsa, Ha Kano, Ha Tu
		Ha Moretinyone, Ha Moiketsi, Ha Mapalooe, Moreneng, Lekhalong Matebeleng,
		Makheka, Ha Setsoto, Ha Kou
4.	Estimated distance of CC centre from district town (km & travel time)	N/A
5.	Total area of community council (km²)	N/A

	Social indicators:	
1.	Total No. of households in the CC area	2414
2.	Average number of persons per household in the CC area	8-9
	(Average household size)	
3.	No. of women headed households in the CC area	561
4.	No. of child headed households in the CC area	344
5.	No. of orphans in the CC-area:	
	a) Paternal orphans	258
	b) Maternal orphans	857
	c) Double orphans	601
6.	No. of vulnerable children in the CC area	397
7.	No. of boys not attending school in the CC area (below 18 years of age)	545
8.	No of girls not attending school in the CC area (below 18 years of age)	395
9.	No. of persons with disabilities in the CC area.	158 • Mental • Hearing
	Specify the forms of disabilities	Paralysis
Sour	ce: Councilors, Chief and Villagers	

	Socio-economic indicators:	
1.	No. of persons receiving food aid in the CC area.	None
2.	No. of households with the following expenditures (Maloti per year)	0 –500: 1272
	in the CC area:	501 – 1000: 682
		Above 1000: 1826
3.	Sources of income and the number of concerned households in the CC area	Trade: 545
		Formal employment:320
		Farming: 1955
4.	No. of people generating incomes from other sources in the CC area. Specify	832 (Home brewed beer sellers, Mohair sellers and grains sellers)
5.	Names and types of associations within the CC area.	Burial Societies: Mpate sheleng, Hang hang
		Farmers Associations: Lihoai tsa Hloahloeng, Thusanang Basotho,
		Kopanang Basotho
		Support Groups: Thusanang ka Lerato, Ikopanyeng, Ipopeng Basotho
		Grocery: Hatooa mose Mosali, Litolobonya
Sourc	e: Councilor and Villagers	

LIKHUTLOANENG F12 | FACT SHEET

	Gender:			
1.	No. of female councilors in the CC area	5	Source: CC Office	
2.	No. of male councilors in the CC area	4	Source: CC Office	
3.	No. of CC staff. (Attach list and specify job titles)	6 Selome Le	phole - <i>Motlatsi oa Mongoli</i>	
		Mahlomola	a Leteba – <i>Messanger</i>	
		Lerato Les	eoana – <i>Molebeli</i>	
		Mabokang	Mabusetsa – Cleaner	
		Likhapha L	Lerotholi – Account Clerk	
		Francis Tla	ali – <i>Mongoli</i>	

	Agricultural sector:	
1.	Number of households with agricultural plots in the CC area.	2019
2.	Average plot sizes in hectares (ha) in the CC area.	N/A
3.	No. of households having land titles (e.g. Form C lease) in the CC area.	N/A
4.	Three main crops produced in the CC area.	• Wheat • Maize
		• Beans
5.	Three main livestock herded in the CC area.	Cattle • Sheep • Goats
6.	Size of public land (hectares of range land) within the CC area.	95 km² Somebody's plot.
7.	List the agricultural services providers available in the CC area	Government: none
	(government and NGOs:)?	NGOs: none
8.	What kind of agricultural projects are planned or under	Planned: Block farming
	implementation in the CC area?	Under implementation: none
_		
Sourc	e: Councilor and Chiefs	

	Health sector:	
1.	Three most prevalent diseases in the CC area	HIV/AIDS T.B Diarrhoea
2.	Names of health centres in the CC area	Government: Not any
		NGOs: Not any
3.	Longest and shortest distance to nearest Health centre (in hours or km)	One to two days
4.	Names of villages whose access to health facilities is worst.	
	No. of people affected	
5.	Readiness of undergoing VCT (Voluntary Counseling and Testing)	• High • Medium
	in the CC area.	• Low
6.	Level of interest to get the results of the test in the CC area	• High • Medium
	(Tick the appropriate situation).	• Low
7.	No. of people dependent on home based care in the CC area.	327
8.	No. of HIV and AIDS Support Groups in the CC area	9
9.	No. of households with toilets in the CC area	Water Systems: 0 VIP: 0 Other types: 4

LIKHUTLOANENG F12 | FACT SHEET

	Education sector:	
1.	Number of primary schools in the CC area	Government: 3 NGOs (e.g. churches): 13
		Private and individually owned:
2.	Number of secondary schools in the CC area	Government: 3 NGOs (e.g. churches): 8
		Private and individually owned: 0
3.	Number of high schools in the CC area	Government: 1 NGOs (e.g. churches): 0
		Private and individually owned: 0
4.	Estimated years of school attendance (not official years)in the CC area:	
	a) Primary school	0
	b) Secondary school	0
	c) High school	0
5.	No of school drop outs in the CC area:	
	c) Primary school	9
	d) Secondary school	4-5
	c) High school	N/A
6.	Names of farmers training centres (FTCs) in the CC area	
7.	Names of other vocational training schools in the CC area:	335
	if available, specify type	
8.	No. of initiation schools in the CC area for the last year until present time	39
9.	No. of initiates in the CC area for the last year until present time	N/A
Sour	ce: Councillor and teachers	

1.	Number of households with access to piped water in the	Public stand pipes: 123
	CC area (within 150m).	• Private: 54
2.	Number of wells in the C area.	Permanent: 6 Perennial: 7
3.	Number of dams in the CC area. Indicate whether they	Communal: 1 Ha Ntja
	are natural or man-made.	Individual:
4.	No. of villages with existing water systems in the CC area	30 minutes to 1hr
5.		5 minutes ha ba sebelisang Lipompo
	Longest and shortest distance to nearest potable water point	Likoepereng, Ha Makoae, Ha Mohlokolo
6.	(hours/kms) in the CC area.	Ha Mafona, Boithetelo
	Names of villages where supply of potable water is reliable and clean.	Pipe system
	No. of households concerned	N/A
7.	What kind of water supply projects are planned or under	Planned: Rural Water Supply and CC Office
	implementation in the CC area?	Under implementation: piped systems
8.	Which institutions are in charge of water supply in the CC area?	N/A
	Are they locally represented?	
	e: Councillors, Chiefs and Villagers	

LIKHUTLOANENG F12 | FACT SHEET

	Total kilometre of Tarred roads (i.e. national roads) in the CC area	2 km
	Names and lengths of existing roads maintained by DRR in the CC area	Gravel: Mokopung Topa
		Earth: N/A
	Longest and shortest distance (km) of villages to nearest "good" road.	62 km
	Names of villages without road access in the CC area.	
	No. of households concerned	
	What kind of road projects are planned or under	N/A
	implementation in the CC area?	gravel road
	What are the transport infrastructure requirements in the CC area?	Planned: Gravel and Earth
		Under implementation:
		Roads Boats Air Strips
		Intermediate means of Transport: - Footbridges - Walk-ways
·.	Which Institutions are in charge of the Road Sector in the CC area?	DRR
	Are they locally represented?	No

	Energy sector:	
1.	Number of households with electricity connections in the CC area.	56
	(i.e. LEC connections)	
2.	Number of villages without electricity in the CC area.	125
3.	Number of households using solar energy in the CC-area	Solar power: 213 Solar cookers and dryers:
4.	Number of households using other energy sources in the CC-area. Specify.	9 generators
5.	Main sources of energy in the CC area	wood
6.	Which institutions are in charge of the electricity sectors in the CC area?	LEC.
	Are they locally represented?	No

١.	No. of villages with landline telephone in the CC area:	0	
	specify number of households with connections		
2.	No. of villages with cell phone reception in the CC area	145	
3.	No. of villages with local TV reception in the CC area	0	
l.	No. of villages with local radio reception in the CC area	89	
5.	No. of villages with access to postal/mail services in the CC area	1	

Trade and commerce sector:	
Number of Businesses in the CC area. Specify type	1 - supermarket
	63 62 - shops
Do they have access to specific market for their products?	No
Are there any financial institutions (e.g. banks, insurances and credit unions)	No
in the CC area? If yes, provide names and location.	
D. Councilor	
	Number of Businesses in the CC area. Specify type Do they have access to specific market for their products? Are there any financial institutions (e.g. banks, insurances and credit unions)

LIKHUTLOANENG F12 | FACT SHEET

	Security sector:	
1.	Number of security service providers in the CC area	Government (Police):
		Private: 1
2.	Number of crime prevention committees in the CC area	67
3.	Names of villages least covered by security services in the CC area.	
4.	Common types of crime cases reported in the CC area	• rape • thefts • fights
5.	No. of stock stolen in the last year in the CC area	• cattle: 28 • sheep: 352
		• goats: 100 • horses: 21
		donkeys: 14

	Environment sector:	
1.	Names of rare, vulnerable and endangered species in the CC area	Flora (plants): traditional medicine, lekhala la thaba, mohlomo, qokoa,
		mohloare, morifi, poone ea tšoene, khoara, mositsane, letapisa, khomo
		ea balisa, setjoetlane
		Fauna (animals): rabbits, pela, tlholo, letsa, jackal, porcupine, mochalla
		Morifi, Letsoapong la Ramoipone, Letsoapong la Sekolong,
2.	Names of areas of interest (that could be protected) within the council area	Ha Motoe (Bushman cave)
		All villages
3.	Names of villages that are facing severe soil erosion in the CC area.	Overgrazing and heavy rains
4.	What are the causes for this severe soil erosion in the CC area?	Existing: Tree planting
5	What are the projects existing, planned or under implementation for natural	Ongoing: Gully rehabilitation, tree planting
	resource management (e.g. tree planting, gully rehabilitation, rehabilitation of	Planned: Soil erosion prevention, rehabilitation of wetlands
	wetlands and soil erosion) in the CC area	
Sour	ce: Councilor	

NKAU F13 | FACT SHEET

NKAU F13

	Population:	
1.	Total population of the community council (CC)	13 620
2.	Male population in the CC area	5 693
3.	Female population in the CC area	7 927
4.	Youth population in the CC area (between 15 and 35 years)	Male:
		Female:
5.	Average population per village in the CC area	300
6.	No. of births in the last year in the CC area	309
7.	No. of 5+ deaths in the last year in the CC area	198
8.	Under 5 deaths in the last year in the CC area	43
Source	e: Councilors	

	CC Profile:	
1.	No. of electoral divisions (EDs) in the CC-area	11
2.	No. of villages in the CC-area	79
3.	Names of villages in the CC-area	Hloahloeng (Ha Nkau), Ha kojana, Pitseng (Ha Reli), Ha Mphuthela, Phuthing (Ha Mphuthela), Ha Seqoke, Ha Malatsi, Ha Mosotho, Ha Ntoahae, Ha Sekhomane (Ha Molele), Matliseng (Ha Molele), Ha Phafoli, Thoteng (Ha Phafol Ha Jopo) (Ha 'Masefabatho), Lithakong (Ha Jopo), Ha Makala/Ha Thuhloane, Monkhoaneng (Ha Motsie), Khohlong Ha Phafoli, Lilibaneng, Wotoeng (Ha Mosele), Khilibiting (Ha Ralebona), Ha Malinyane, Sehaula (Ha Makoanye), Ha Madodene, Ha Matlokoa, Ha Setlhotlelo, Ha Ralebona, Ha Ntoane, Ha Thiba-li-Eme, makokong, Malumeleng, Ha Mokhele (Mangaung), Ha Senekeneke, Ha Emile, Ha Kajeng, Ha Mantsoe-a-Batho, Ha Mpusi, Ha Ntozimbi, Mafosieng, Makhalong (Ha Kepo), Leribe, Ha 'Matsa (Moreneng), Ha 'Matsa (Lithakong), Matsabeng, Sehaula, Khohlong (Ha Motlaki), Ha Makhetha, Ha Selone, Mphoko, Ha Mokotso, Ha Nkopane, Khorong (Ha Secha Kahlolo, Thabong (Ha Mokotso), Ha Makakane, Ha Morema, Ha Boroko, Ha Liau, Ha Nonyane, Panteng (Ha Setone), Mafielong, kerekeng (Ha Liau), Ha Moepholi, Ha Lechesa, Ha Lenyatsa, Ha Moahloli, Ha Pholo, Ha Tšolo, Ha Rankhoba, Ha Rabele, Khubetsoana (Ha Lechesa) and Ha Chalotsane.
4.	Estimated distance of CC centre from district town (km & travel time)	Around 200 kilometres
5.	Total area of community council (km²)	148.05 km²

■NKAU F13 | FACT SHEET ■

	Social indicators:			
1.	Total No. of households in the CC area	2 140		
2.	Average number of persons per household in the CC area	5 to 8 individuals		
	(Average household size)			
3.	No. of women headed households in the CC area	859		
4.	No. of child headed households in the CC-area	148		
5.	No. of orphans in the CC area:	862		
	a) Paternal orphans	407		
	b) Maternal orphans	252		
	c) Double orphans	203		
6.	No. of vulnerable children in the CC area	72		
7.	No. of boys not attending school in the CC area (below 18 years of age)	127		
8.	No of girls not attending school in the CC area (below 18 years of age)	53		
9.	No. of persons with disabilities in the CC area. Specify the	107 blindness, cripple, lame, dumb		
	forms of disabilities			
Source	Source: Councilors			

	Socio-economic indicators:	
1.	No. of persons receiving food aid in the CC area.	N/A
2.	No. of households with the following expenditures (Maloti per year)	0 – 500: 61
	in the CC area.	501 – 1000: 21
		Above 1000: 35
3.	Sources of income and the number of concerned households	Trade: 35
	in the CC area	Formal employment: 87
		Farming: 1390
4.	No. of people generating incomes from other sources	Selling of brooms, selling of baskets, i.e., thatch baskets
	in the CC area. Specify	sewing and selling of grass used for roofing huts. (67)
5.	Names and types of associations within the CC area	Funeral associations: (Letšoele le beta poho Basotho, Kopano ke matla, Tsoho la monna ke mokolla, Tšoele le beta poho Ha 'Muso, Matsoho a hlatsoana, Vulture association, Thusanang Basotho, Thusanang ka lerato) Litolobonya/Woman Traditional Dancers Association (Litolobonya) (Hatoa mose mosali, Bana ba khoale ba bitsana ka mololi, Lenong la Lihlaba, 'Muso thusanang, Itekeng Basotho) Youth Football Association ('Maliepetsana) Football Association (Rising stars association)
Source	ce: Councilors	sanang, Itekeng Basotho) Youth Football Association ('M

NKAU F13 | FACT SHEET

	Gender:	
1.	No. of female councilors in the CC area	5
2.	No. of male councilors in the CC area	6
3.	No. of CC staff. (Attach list and specify job titles)	6 (Community council secretary,
		accounts clerk, clerical assistant,
		cleaner, messenger and watch man)
Source	Councilors and CCS	

	Agricultural sector:	
1.	Number of households with agricultural plots in the CC area.	1390
2.	Average plot sizes in hectares (ha) in the CC area.	1.95-2.1 hectares
3.	No. of households having land titles (e.g. Form C lease) in the CC area.	88
4.	Three main crops produced in the CC-area.	Maize Sorghum
		• Beans
5.	Three main livestock herded in the CC area.	Sheep Cattle Goats
6.	Size of public land (hectares of range land) within the CC area.	
7.	List the agricultural services providers available in the CC area	Government: Agric/ SANReMP
	(government and NGOs:)?	NGOs: SMARTD, MOVE and SERUMULA
8.	What kind of agricultural projects are planned or under	Planned: Tree plantation
	implementation in the CC area?	Under implementation: N/A
Sour	ce: Councilors and Ministry of Agriculture	-

■ NKAU F13 | FACT SHEET ■

	Health sector:	LIIV LAIDO TR. D. L
1.	Three most prevalent diseases in the CC area	HIV and AIDS • T.B • Diarrhoea
2.	Names of health centres in the CC area	Government: Hloahloeng Health Centre
		NGOs: Not any
3.	Longest and shortest distance to nearest Health centre (in hours or km)	One to two days
4.	Names of villages whose access to health facilities is worst.	Ha Seqoke, Ha Malatsi, Ha Mosotho, Ha Ntoahae, Ha Sekhomane
	No. of people affected	(Ha Molele), Matliseng (Ha Molele), Ha Phafoli, Thoteng (Ha Phafoli),
		Ha Jopo (Ha 'Masefabatho), Lthakong (Ha Jopo), Ha Makala/Ha Thuhloar
		Monkhoaneng (Ha Motsie), Khohlong Ha Phafoli, Lilibaneng, Motoeng
		(Ha Mosele), Khilibiting (Ha Ralebona), Ha Malinyane, Sehaula
		(Ha Makoanye), Ha Madodene, Ha Matlokoa, Ha Setlhotlelo, Ha Ralebona
		Ha Ntoane, Ha Thiba-li-Eme, Makokong, Malumeleng, Ha Mokhele
		(Mangaung), Ha Senekeneke, Ha Emile, Ha Kajeng, Ha Mantsoe-a-Batho
		Ha Mpusi, Ha Ntozimbi, Mafosieng, Makhalong (Ha Kepo), Leribe, Ha 'Ma
		(Moreneng), Ha 'Matsa (Lithakong), Matsabeng, Sehaula, Khohlong
		(Ha Motlaki), Ha Makhetha, Ha Selone, Mphoko, Ha Mokotso, Ha Nkopan
		Khorong (Ha Seo), Ha Kahlolo, Thabong (Ha Mokotso), Ha Makakane,
		Ha Morema, Ha Boroko, Ha Liau, Ha Nonyane, Panteng (Ha Setone),
		Mafielong, kerekeng (Ha Liau), Ha Moepholi, Ha Lechesa, Ha Lenyatsa,
		Ha Moahloli, Ha Pholo, Ha Tšolo, Ha Rankhoba, Ha Rabele, Khubetsoana
		(Ha Lechesa) and Ha Chalotsane.
 5.	Readiness of undergoing VCT (Voluntary Counseling and Testing)	High** • Medium
	in the CC area.	• Low
6.	Level of interest to get the results of the test in the CC area	• High** • Medium
	(Tick the appropriate situation).	· Low
	No. of people dependent on home based care in the CC area.	N/A
8.	No. of HIV and AIDS support groups in the CC area	11
9.	No. of households with toilets in the CC area	Water Systems: N/A VIP: 2141 Other types: N/A

NKAU F13 | FACT SHEET |

	Education sector:	
1.	Number of primary schools in the CC-area	Government: 9 NGOs (e.g. churches): 11
		Private and individually owned: N/A
2.	Number of secondary schools in the CC-area	Government: 1 NGOs (e.g. churches): N/A
		Private and individually owned: N/A
3.	Number of high schools in the CC-area	Government: N/A NGOs (e.g. churches): N/A
		Private and individually owned: N/A
1.	Estimated years of school attendance (not official years)in the CC area:	
	a) Primary school	7
	b) Secondary school	3
	c) High school	2
5.	No of school drop outs in the CC-area:	
	c) Primary school	320
	d) Secondary school	23
	c) High school	N/A
6.	Names of farmers training centres (FTCs) in the CC area	
7.	Names of other vocational training schools in the CC area.	N/A
	If available, specify type.	N/A
3.	No. of initiation schools in the CC area for the last year until present time	8
 9.	No. of initiates in the CC area for the last year until present time	Males: 244 Females: 15

NKAU F13 | FACT SHEET

	Water sector:	
1.	Number of households with access to piped water in the	Public stand pipes: 2141
	CC-area (within 150m).	Private: N/A Handpipes: N/A
2.	Number of wells in the CC area.	Permanent: 49 Perennial: 18
3.	Number of dams in the CC area. Indicate whether they	Communal: N/A
	are natural or man-made.	Individual: N/A
4.	No. of villages with existing water systems in the CC-area	79
5.	Longest and shortest distance to nearest potable water point	50 meters to 150 meters
	(hours/kms) in the CC area.	
6.	Names of villages where supply of potable water is reliable and clean:	N/A
	no. of households concerned	
	What kind of water supply projects are planned or under	Planned: extension of water supply: N/A
7.	implementation in the CC area?	Under implementation: extension of water pipes/standpipes : N/A
	Which institutions are in charge of water supply in the CC area?	RWS and IRISH AID
8.	Are they locally represented?	

NKAU F13 | FACT SHEET

۱.	Total kilometer of tarred roads (i.e. national roads) in the CC area	N/A
2.	Names and lengths of existing roads maintained by DRR in the CC area	Gravel:
		Earth: Lehonyeling-Kojang 25 km
3.	Longest and shortest distance (km) of villages to nearest "good" road.	50 Meters - 15 kilometres
4.	Names of villages without road access in the CC area.	Ha Seqoke, Ha Malatsi, Ha Mosotho, Ha Ntoahae, Ha Sekhomane
	No. of households concerned	(Ha Molele), Matliseng (Ha Molele), Ha Phafoli, Thoteng (Ha Phafoli),
		Lithakong (Ha Makala/Ha Thuhloane, Monkhoaneng (Ha Motsie), Khohlong,
		Lilibaneng, Motoeng (Ha Mosele), Ha Malinyane, Sehaula (Ha Makoanye),
		Ha Madodene, Ha Matlokoa, Ha Setlhotlelo, Ha Ntoane, Ha Thiba-li-Eme,
		Makokong, Malumeleng, Ha Mokhele (Mangaung), Ha Senekeneke,
		Ha Emile, Ha Kajeng, Ha Mantsoe-a-Batho, Ha Mpusi, Ha Ntozimbi,
		Mafosieng, Makhalong (Ha Kepo), Leribe, Ha 'Matsa (Moreneng), Ha 'Matsa
		(Lithakong), Matsabeng, Sehaula, Khohlong (Ha Motlaki), Ha Makhetha,
		Ha Selone, Mphoko, Ha Mokotso, Ha Nkopane, Khorong (Ha Seo), Ha
		Kahlolo, Thabong (Ha Mokotso), Ha Makakane, Ha Morema, Ha Boroko,
		Ha Liau, Ha Nonyane, Panteng (Ha Setone), Mafielong, kerekeng (Ha Liau),
		Ha Moepholi, Ha Lechesa, Ha Lenyatsa, Ha Moahloli, Ha Pholo, Ha Tšolo,
		Ha Rankhoba, Ha Rabele, Khubetsoana (Ha Lechesa) le Ha Chalotsane.
5.	What kind of road projects are planned or under	Planned: N/A
	implementation in the CC area?	Under implementation: building of a bridge that connects
		Hloahloeng and Seforong
6.	What are the transport infrastructure requirements in the CC area?	Roads Boats Air Strips
		Intermediate means of Transport: - footbridges - walk-ways
7.	Which Institutions are in charge of the Road Sector in the CC area?	DRR
	Are they locally represented?	

	Energy sector:	
1.	Number of households with electricity connections in the CC area.	N/A
	(i.e. LEC connections)	
2.	Number of villages without electricity in the CC area.	79
3.	Number of households using solar energy in the CC area	Solar power: 104 Solar cookers and dryers: 25
4.	Number of households using other energy sources in the CC area. Specify.	Generator: 1
5.	Main sources of energy in the CC area	parraffin, wood, cow dung and gas
6.	Which institutions are in charge of the electricity sectors in the CC area?	LEC
	Are they locally represented?	
Source	be: Councilors	

	Communication sector:		
1.	No. of villages with landline telephone in the CC area:	N/A	
	specify number of households with connections		
2.	No. of villages with cell phone reception in the CC area	N/A	
3.	No. of villages with local TV reception in the CC area	N/A	
4.	No. of villages with local radio reception in the CC area	79	
5.	No. of villages with access to postal/mail services in the CC area	N/A	

	Trade and commerce sector:	
1.	Number of Businesses in the CC area. Specify type	35 (cafes and shops and a Lucky 7)
2.	Do they have access to specific market for their products?	N/A
3.	Are there any financial institutions (e.g. banks, insurances and credit unions) in the CC area? If yes, provide names and location.	N/A
Sou	rce: Councilor	

NKAU F13 | FACT SHEET

	Security sector:	
1.	Number of security service providers in the CC area	Government (Police): N/A
		Private: N/A
2.	Number of crime prevention committees in the CC area	11
3.	Names of villages least covered by security services in the CC area.	Hloahloeng (Ha Nkau), Ha Kojana, Pitseng (Ha Reli), Ha Mphuthela,
		Phuthing (Ha Mphuthela), Ha Seqoke, Ha Malatsi, Ha Mosotho, Ha Ntoahae,
		Ha Sekhomane (Ha Molele), Matliseng (Ha Molele), Ha Phafoli, Thoteng
		(Ha Phafoli), Ha Jopo (Ha M'asefabatho), Lithakong (Ha Jopo), Ha Makala/H
		Thuhloane, Monkhoaneng (Ha Motsie), Khohlong Ha Phafoli, Lilibaneng,
		Motoeng (Ha Mosele), Khilibiting (Ha Ralebona), Ha Malinyane, Sehaula
		(Ha Makoanye), Ha Madodene, Ha Matlokoa, Ha Setlhotlelo, Ha Ralebona,
		Ha Ntoane, Ha Thiba-Li-Eme, makokong, Malumeleng, Ha Mokhele
		(Mangaung), Ha Senekeneke, Ha Emile, Ha Kajeng, Ha Mantsoe-a-Batho,
		Ha Mpusi, Ha Ntozimbi, Mafosieng, Makhalong (Ha Kepo), Leribe, Ha 'Matsi
		(Moreneng), Ha 'Matsa (Lithakong), Matsabeng, Sehaula, Khohlong
		(Ha Motlaki), Ha Makhetha, Ha Selone, Mphoko, Ha Mokotso, Ha Nkopane,
		Khorong (Ha Seo), Ha Kahlolo, Thabong (Ha Mokotso), Ha Makakane,
		Ha Morema, Ha Boroko, Ha Liau, Ha Nonyane, Panteng (Ha Setone),
		Mafielong, Kerekeng (Ha Liau), Ha Moepholi, Ha Lechesa, Ha Lenyatsa,
		Ha Moahloli, Ha Pholo, Ha Tšolo, Ha Rankhoba, Ha Rabele,
		Khubetsoana (Ha Lechesa) le Ha Chalotsane.
4.	Common types of crime cases reported in the CC area	common assault
5.	No. of stock stolen in the last year in the CC area	• cattle: 93 • sheep: 2 669 • goats: 59
		horses: 36 • donkeys: 10

NKAU F13 | FACT SHEET

1.	Names of rare, vulnerable and endangered species in the CC area	Flora (plants): hloenya, moli, sehloko, khomo-ea-balisa,
		lesoko, phonyoka, khoara
		Fauna (animals): matsa, tlholo, 'mutla le lipela
2.	Names of areas of interest (that could be protected) within the council area	N/A
3.	Names of villages that are facing severe soil erosion in the CC area.	Hloahloeng (Ha Nkau), Ha Kojana, Pitseng (Ha Reli), Ha Mphuthela,
		Phuthing (Ha Mphuthela), Ha Seqoke, Ha Malatsi, Ha Mosotho,
		Ha Ntoahae, Ha Sekhomane (Ha Molele), Matliseng (Ha Molele),
		Ha Phafoli, Thoteng (Ha Phafoli), Ha Jopo (Ha M'asefabatho), Lthakon
		(Ha Jopo), Ha Makala/Ha Thuhloane, Monkhoaneng (Ha Motsie),
		Khohlong Ha Phafoli, Lilibaneng, Motoeng (Ha Mosele), Khilibiting
		(Ha Ralebona), Ha Malinyane, Sehaula (Ha Makoanye), Ha Madodene
		Ha Matlokoa, Ha Setlhotlelo, Ha Ralebona, Ha Ntoane, Ha Thiba-li-Em
		Makokong, Malumeleng, Ha Mokhele (Mangaung), Ha Senekeneke,
		Ha Emile, Ha Kajeng, Ha Mantsoe-a-Batho, Ha Mpusi, Ha Ntozimbi,
		Mafosieng, Makhalong (Ha Kepo), Leribe, Ha 'Matsa (Moreneng),
		Ha 'Matsa (Lithakong), Matsabeng, Sehaula, Khohlong (Ha Motlaki),
		Ha Makhetha, Ha Selone, Mphoko, Ha Mokotso, Ha Nkopane, Khorong
		(Ha Seo), Ha Kahlolo, Thabong (Ha Mokotso), Ha Makakane,
		Ha Morema, Ha Boroko, Ha Liau, Ha Nonyane, Panteng (Ha Setone),
		Mafielong, Kerekeng (Ha Liau), Ha Moepholi, Ha Lechesa,
		Ha Lenyatsa, Ha Moahloli, Ha Pholo, Ha Tšolo, Ha Rankhoba,
		Ha Rabele, Khubetsoana (Ha Lechesa) le Ha Chalotsane.
4.	What are the causes for this severe soil erosion in the CC-area?	over grazing • burning of grass • heavy rain and storm
5	What are the projects existing, planned or under implementation for natural	Existing: Tree plantation
	resource management (e.g. tree planting, gully rehabilitation, rehabilitation	Ongoing: N/A
	of wetlands and soil erosion) in the CC area	Planned: Tree plantation

QABANE F14

		Population:	
	1.	Total population of the Community Council (CC)	8209
-	2.	Male population in the CC-area	4053
	3.	Female population in the CC-area	4160
	4.	Youth population in the CC area (between 15 and 35 years)	Male: 2299
			Female: 1716
	5.	Average population per village in the CC-area (to be filled later)	122
	6.	No. of births in the last year in the CC-area	170
	7.	No. of 5+ deaths in the last year in the CC-area	115
	8.	Under 5 deaths in the last year in the CC-area	49
5	Source	e: Councilor and Chiefs	

	CC Profile:	
1.	No. of electoral divisions (EDs) in the CC area	
2.	No. of villages in the CC area	73
3.	Names of villages in the CC area (to be attached)	Tsosane, Setebatebe, Bereng, Morutlho, Tsemane, Khate, Sethaleng,
		Khaba, Pesi, Sehaula, Sekitsing, Tesi, Maputšeng, Khatleng, Bataung,
		Moeaneng, Moeti, Letsoapong, Mpolokoana, Leribe, Seilane, Matateng,
		Scout, Thaba-tšoeu, Kolochana, Matsatseng, Koti-sphola, Sekameng,
		Motšoanakaba, Shopong, Montši, Tšoane, Litšoeneng, Oalatsa, Molomo,
		Moreneng, Moeaneng, Sekhutlong, Thaba-ntšo, Lekhaleng, Molisana,
		Letlapeng, Erenese, Tlhakoaneng, Mohale, Khiba, Phalo, Tiping,
		Matsoeteng, Mohlomo, Litajaneng, Ha Ramatatiele, Khohlong, Pula-likhama
		Qoloane, Phuthing, Moisa, Makokoaneng, Mokoallong, Polasi, Rantauleng,
		Sek'heni, Rantauleng, Sek'heni, Shaoli, Ratake, Setofolo, Masupha,
		Seiso, Makaofa, Montšo
4.	Estimated distance of CC centre from district town (in km and travel time)	250 km
5.	Total area of community council (km²)	

QABANE F14 | FACT SHEET I

	Social indicators:	
1.	Total No. of households in the CC area	1878
2.	Average number of persons per household in the CC area	4
	(Average household size)	
3.	No. of women headed households in the CC area	652
4.	No. of child headed households in the CC area	15
5.	No. of orphans in the CC area:	1030
	a) Paternal orphans	610
	b) Maternal orphans	313
	c) Double orphans	131
6.	No. of vulnerable children in the CC area	194
7.	No. of boys not attending school in the CC area (below 18 years of age)	192
8.	No of girls not attending school in the CC area (below 18 years of age)	33
9.	No. of persons with disabilities in the CC area.	110
	Specify the forms of disabilities	
Source	e: Councilors and Support Groups	

	Socio-economic indicators:	
1.	No. of persons receiving food aid in the CC area.	11
2.	No. of households with the following expenditures (Maloti per year)	0 – 500:
	in the CC area:	501 – 1000:
		Above 1000:
3.	Sources of income and the number of concerned households	Trade:
	in the CC area	Formal employment:
		Farming:
4.	No. of people generating incomes from other sources	
	in the CC area. Specify	
5.	Names and types of associations within the CC area	Informal Burial Society
		Kopanang Basotho
		Ithuseng #1 Agricultural Society
		Tsoha u iketsetse
		Iketsetseng Bacha Production Community
Sourc	e: Councilors	

	Gender:	
1.	No. of female councilors in the CC area	6
2.	No. of male councilors in the CC area	5
3.	No. of CC staff. (Attach list and specify job titles)	6
		Seeng Moiloa - Community Council Secretary
		Thato Ntereke - Clerical Assistance
		Katleho Pholo - Account Cleck
		Tebello Lebaka – <i>Messenger</i>
		'Masempe Kheeke - Cleaner
		Selone Machoba - Watchman

1.	Number of households with agricultural plots in the CC area.	1078
2.	Average plot sizes in hectares (ha) in the CC area.	
3.	No. of households having land titles (e.g. Form C lease) in the CC-area.	
4.	Three main crops produced in the CC-area.	Maize Sorghum
		• Beans
5.	Three main livestock herded in the CC area.	· Sheep · Cattle · Goats
6.	Size of public land (hectares of range land) within the CC area.	
7.	List the agricultural services providers available in the CC area	Government: Department of Agriculture
	(government and NGOs:)?	NGOs: Smart Partnership
8.	What kind of agricultural projects are planned or under	Planned: 0
	implementation in the CC area?	Under implementation: 0

QABANE F14 | FACT SHEET

1.	Three most prevalent diseases in the CC area	HIV and AIDS T.B Diarrhoea
2.	Names of health centres in the CC area	Government: 0
		NGOs: 0
3.	Longest and shortest distance to nearest Health centre (in hours or km)	12 hours
4.	Names of villages whose access to health facilities is worst.	Tsosane, Setebatebe, Bereng, Morutlho, Tsemane, Khate, Sethaleng,
	No. of people affected	Khaba, Pesi, Sehaula, Sekitsing, Tesi, Maputšeng, Khatleng, Bataung,
		Moeaneng, Moeti, Letsoapong, Mpolokoana, Leribe, Seilane, Matateng,
		Scout, Thaba-tšoeu, Kolochana, Matsatseng, Koti-sphola, Sekameng,
		Motšoanakaba, Shopong, Montsi, Tsoane, Litšoeneng, Oalatsa, Molomo,
		Moreneng, Moeaneng, Sekhutlong, Thaba-ntšo, Lekhaleng, Molisana,
		Letlapeng, Erenese, Tlhakoaneng, Mohale, Khiba, Phalo, Tiping,
		Matsoeteng, Mohlomo, Litajaneng, Ha Ramatatiele, Khohlong, Pula-likhama
		Qoloane, Phuthing, Moisa, Makokoaneng, Mokoallong, Polasi, Rantauleng,
		Sek'heni, Rantauleng, Sek'heni, Shaoli, Ratake, Setofolo, Masupha,
		Seiso, Makaofa, Montšo
		# of people involved = 8209
5.	Readiness of undergoing VCT (Voluntary Counseling and Testing)	• High**
	in the CC area.	• Medium
		• Low
6.	Level of interest to get the results of the test in the CC area	• High**
	(Tick the appropriate situation).	• Medium
		• Low
7.	No. of people dependent on home based care in the CC area.	50
8.	No. of HIV and AIDS Support Groups in the CC area	26
9.	No. of households with toilets in the CC area	Water Systems: 0 VIP: 5 Other types: 24

1.	Number of primary schools in the CC area	Government: 1 NGOs (e.g. churches): 9
		Private and individually owned: 0
2.	Number of secondary schools in the CC area	Government: 1 NGOs (e.g. churches): 1
		Private and individually owned: 0
3.	Number of high schools in the CC area	Government: 0 NGOs (e.g. churches): 0
		Private and individually owned: 0
4.	Estimated years of school attendance (not official years)in the CC area:	
	a) Primary school	9
	b) Secondary school	5
	c) High school	n/a
5.	No of school drop outs in the CC area:	
	c) Primary school	16
	d) Secondary school	-
	c) High school	-
ô.	Names of farmers training centres (FTCs) in the CC area	
7.	Names of other vocational training schools in the CC area.	0
	If available, specify type	0
3.	No. of initiation schools in the CC area for the last year until present time	8
9.	No. of initiates in the CC area for the last year until present time	Males: 271 Females: 0

	Water sector:		
1.	Number of households with access to piped water in the	Public stand pipes: 148	
	CC-area (within 150m).	Private: 0 Hand pumps: 0	
2.	Number of wells in the CC area.	Permanent: 90 Perennial: 148	
3.	Number of dams in the CC area. Indicate whether they	Communal: 4	
	are natural or man-made.	Individual: 1	
4.	No. of villages with existing water systems in the CC area	43	
5.	Longest and shortest distance to nearest potable water point	20 minutes	
	(hours/kms) in the CC area.		
6.	Names of villages where supply of potable water is reliable and clean.	Seiso, Polasi, Rathaba, Letlapeng, Tšosane, Bereng, Morutlho, Khamakhamane,	
	No. of households concerned	Letumonyane, Moisa, Phulalikhama, Phuthing, Khohlong, Makokoaneng, Mohale,	
		Khiba, Tlhakoaneng, Erenese, Letlapeng, Tsoane, Koti-sephola, Poriki,	
		Letsoapong, Pesi, Khaba, Tesi, Sehaula, Maputšeng.	
7.	What kind of water supply projects are planned or under	Planned: Tesi, Maphutšeng, Pesi, Khaba, Phuthing, Khohlong, Litajaneng,	
	implementation in the CC area?	Ha Ra Matatiele	
		-To add pumps	
		Under implementation: Addition of water taps in poriki,	
		Letsoapong, Letsatsaneng	
		 New water taps for Letumonyane 	
		• Cleaning of water tanks	
8.	Which institutions are in charge of water supply in the CC area?	Rural Water Supply and Irish Aid (Tebellong)	
	Are they locally represented?		
Source	e: Councillors and Rural Water Supply		

1.	Total kilometer of tarred roads (i.e. national roads) in the CC area	0
2.	Names and lengths of existing roads maintained by DRR in the CC-area	Gravel: 0
		Earth: Setofole-Khamakhamane (8.7km)
3.	Longest and shortest distance (km) of villages to nearest "good" road.	2 km - 20 km
4.	Names of villages without road access in the CC area.	Tsosane, Setebatebe, Bereng, Morutlho, Tsemane, Khate, Sethaleng,
	No. of households concerned	Khaba, Pesi, Sehaula, Sekitsing, Tesi, Maputšeng, Khatleng, Bataung,
		Moeaneng, Moeti, Letsoapong, Mpolokoana, Leribe, Seilane, Matateng,
		Scout, Thaba-tšoeu, Kolochana, Matsatseng, Koti-sphola, Sekameng,
		Motsoanakaba, Shopong, Montsi, Tsoane, Litšoeneng, Oalatsa, Molomo,
		Moreneng, Moeaneng, Sekhutlong, Thaba-ntšo, Lekhaleng, Molisana,
		Letlapeng, Erenese, Tihakoaneng, Mohale, Khiba, Phalo, Tiping, Matsoeteng.
		Mohlomo, Litajaneng, Ha Ramatatiele, Khohlong, Pula-likhama, Qoloane,
		Phuthing, Moisa, Makokoaneng, Mokoallong, Polasi, Rantauleng,
		Sek'heni, Rantauleng, Sek'heni, Shaoli, Ratake
5.	What kind of road projects are planned or under	Planned: Khamakhamane - Tiping
	implementation in the CC area?	Under implementation: Preparation of Setofole - Khamakhamane
6.	What are the transport infrastructure requirements in the CC area?	Roads Boats Air Strips
		Intermediate means of Transport: - Footbridges - Walk-ways
7.	Which Institutions are in charge of the Road Sector in the CC area?	Department of Rural Roads
	Are they locally represented?	

	Energy sector:	
1.	Number of households with electricity connections in the CC area.	0
	(i.e. LEC connections)	
2.	Number of villages without electricity in the CC area.	73
3.	Number of households using solar energy in the CC area	Solar power: 132 Solar cookers and dryers: 0
4.	Number of households using other energy sources in the CC area. Specify.	1746
5.	Main sources of energy in the CC area	Wood and dry cow dung
6.	Which institutions are in charge of the electricity sectors in the CC area?	None
	Are they locally represented?	
Source	ce: Councilors	

	Communication sector:		
1.	No. of villages with landline telephone in the CC area.	0	
	Specify number of households with connections		
2.	No. of villages with cell phone reception in the CC area	3	
3.	No. of villages with local TV reception in the CC area	0	
4.	No. of villages with local radio reception in the CC area	71	
5.	No. of villages with access to postal/mail services in the CC area	0	
Source	e: Councilors		

	Trade and commerce sector:		
1.	Number of Businesses in the CC area. Specify type	18 mini-shops	
2.	Do they have access to specific market for their products?		
3.	Are there any financial institutions (e.g. banks, insurances and credit unions)	Their market is only the local people	
	in the CC area? If yes, provide names and location.	No	
Sourc	Source: Councilors		

	Security sector:	
	Number of security service providers in the CC area	Government (Police): 0
		Private: 0
2.	Number of crime prevention committees in the CC area	23
3.	Names of villages least covered by security services in the CC area.	Tšosane, Setebatebe, Bereng, Morutlho, Tsemane, Khate, Sethaleng,
		Khaba, Pesi, Sehaula, Sekitsing, Tesi, Maputšeng, Khatleng, Bataung,
		Moeaneng, Moeti, Letsoapong, Mpolokoana, Leribe, Seilane, Matateng,
		Scout, Thaba-tšoeu, Kolochana, Matsatseng, Koti-sphola, Sekameng,
		Motšoanakaba, Shopong, Montši, Tšoane, Litšoeneng, Oalatsa, Molomo,
		Moreneng, Moeaneng, Sekhutlong, Thaba-ntšo, Lekhaleng, Molisana,
		Letlapeng, Erenese, Tlhakoaneng, Mohale, Khiba, Phalo, Tiping,
		Matsoeteng, Mohlomo, Litajaneng, Ha Ramatatiele, Khohlong,
		Pula-likhama, Qoloane, Phuthing, Moisa, Makokoaneng, Mokoallong,
		Polasi, Rantauleng, Sek'heni, Rantauleng, Sek'heni, Shaoli, Ratake,
		Setofolo, Masupha, Seiso, Makaofa, Montšo
4.	Common types of crime cases reported in the CC area	stock theft • killings
5.	No. of stock stolen in the last year in the CC area	Cattle: 593
		Horses: 57 Donkeys: 28

QABANE F14 | FACT SHEET I

	Names of rare, vulnerable and endangered species in the CC area	Flora (plants): cheche, koelitsana, mofifi, moretele, bokhoe, mohlomo
	ivallies of fale, vullicrable and endangered species in the oo area	
		khoara, selepe, mositsane, tšinabelo, sehalahala, hloenya, lekhapu,
		phonyoka, khomo-ea-balisa, moseha, qokoa.
		Fauna (animals): here, rock rabbits, bucks, nakeli, tlholo, lelora, rapeisi
	Names of areas of interest (that could be protected) within the council area	Khama, Baroeng, Sethunyeng, Thaba-ntšo, 'Mamphale, Sekheni,
		Makopokopo, Sekhejana, Seketsing, Lejoaneng,
		Thaba-khubelu (kaofela ke mahaha) le Khomong Rock.
1.	Names of villages that are facing severe soil erosion in the CC area.	Mpolokoane, Leribe, Motšoanakaba, Scout, Ralilochane, Tšoane,
5		Litsoeneng, Khate, Khaba, Sethaleng, Mpharane, Mohale, Molisana,
		Makokaneng, Moisa, Ramoruthlo, Tšosane, Setofole, Mokoafa,
		Sek'heni, Khamakhamane, Setlhotlelo, Letumonyane.
	What are the causes for this severe soil erosion in the CC area?	Topology, heavy rains, winds
	What are the projects existing, planned or under implementation for natural	Existing: • Plantation of trees
	resource management (e.g. tree planting, gully rehabilitation, rehabilitation	• Strips
	of wetlands and soil erosion) in the CC area	Ongoing: • Building of strips
		Planned: • Plantation of trees
		Plantation of grass
		Building of strips

lational constituency	Community council name and code	ED name and code	Villages	Names of councillo
Taung No. 56	Siloe F01	F0101	Qhoqoane	Ratolo Tieh
		F0102	Siloe Raselepe Moetsane Moko Salemone	Morake Mahlomph
			Popolosi Ntilane Matsoareng Rantsie	
		F0103	Pii Mahlele Monyake Tsoloane Maralleng	Moloko Ponts
		F0104	Mosehlana Ramonate Majoale Majakaneng	Mohlalefi Nkunk
		F0105	Salang • Matsie • Leribe • Thabong	Nonyana 'Matebel
		F0106	Linareng	Matsie 'Matiisets
			Raubi Seabo	
		F0107	Tlokotsing • Morumotšo • Thabaneng • Tsienyane	Ntelele 'Malebohar
			Thotaneng	
		F0108	· Lehloaneng · Motoko · Motšoanyane	Mosole Thaar
		F0109	Mokoroane Mahoete	Mosole Richa
			Khojane Sephapo	
		F0110	Teheli	Mokoroar
			Phuthing Mokausi Montso	'Mamopheth
		F0111	Pontšeng • Qalike • Mokhele • Raboko • Thella • Pitsi	Mafethe 'Mamosoabo

ADMINISTRATION

National constituency	Community council name and code	ED name and code	Villages	Names of councillors
Qhalasi No.57	Mashaleng F02	Matsatseng F0201	Maqhena Ha Mphaki	Khalefi M'arethabile
			Janki Sefateng Matsatseng Majakaneng	
		Ha Tšepo F0202	Makhaphela • Old-Hoek • M'anyeleng • Hlokomelang	Molete Mohap
			Matabane	
		Majapereng F0203	Khitšane Thabaneng Lipeleng Boikano	Sehlabaka M'am'ota
			Pontšeng Ramoitoi Mokhethi	
		Ha Mahase F0204	Letsoaing Matebeleng Panta Maseteling	Mothabeng M'antsieng
			Mahase	
		Qhalasi F0205	Motikoane	Ts'ehlo Morotol
			Nama-o-Lule	
		Ha Makhathe F0206	• Ha Makhate • Lihojeng • Ha Raphiri	Malapane M'athabo
		Makhineng F0207	Likhutloaneng	Makhale Ntebaleng
			• Ha Mokhesi • Ha Mokhatla	
		Liphiring F0208	Mabalane Liphiring	Sefali Makotae
		Maphohloane F0209	Maphohloane • Molomo • Nchoba • Matebeleng	
		Potsane F0210	• Ha Thuhlo Ha Lekhoaba • Ha Tšolo • Bulu-Bulu	Mohale Teboho
			Likoeneng • Sekhutlong • Potsane • Qalakha 1	
			Qalakha 2 Lekhema 1 Lekhema 2	

National constituency	Community council name and code	ED name and code	Villages	Names of councillors
Mohale's Hoek	Motlejoeng F03	Motlejoeng F0301	Likhutlong bochabela Likhutlong bophirima	Tumo Mathota
No. 58		Sankatana Fo302	Sankatana	Maliau Ntsau
		Ha tlali F0303	Tlali	Mosiuoa Ramokoning
		Mesitsaneng F0304	Mesitaneng	
		Ha Ra Lineo, F0305	• Ra Lineo • Mataoeng	Mareboleke Motsoikha
		Ha Thaba-Bosiu F0306	Thaba-Bosiu Poulo Senekal Matsie Potsanyane	Putsoa None
		Ha Khoaba lea Buoa	Khoaba lea Bua Tumo Majakaneng	Khopiso Siloane
		F0307	Kantini Mateleng	
		Thaba-Putsoa F0308	Thaba-Putsoa	Mathabang Malesela
		Braakfontein F0309	Braakfontein	Mabakoena Khechane
		Motlejoeng F0310	• Rush • Hokoane	Thomo Phinela
			Thoteng	
		Ramarumo F0311	Ramarumo	'Makolitso Mphetho

ADMINISTRATION

National constituency	Community council name and code	ED name and code	Villages	Names of councillors
Mohale's Hoek No. 58	Khoelenya F04	F0401	 Ha Rakoloi Mahuleng Marabeng Ha Lesanta Ha 'Mane Ha Fako Lekhalong Ha Masita Ha 'Matlhakeli Ha Fako Ha Mokotso Ha Palollo Ha Sehloho Taung Ha Tšoana Robita Ha Phetela Ha Makhisa 	Mankoto Motlatsi
		F0402	 Ha Mokhoenyana Ha Smith Posholi Ha Thetso Posholi Ha Thetso Posholi Phuthing Moeaneng Ha Khosi Ha Selouoe Ha Setotoma Ha Moiloa Ha Moiloa Ha Pamololi Ha peli 	Matsoso Tsotang
		F0403	 Ha Chopho · Ha Jobo · Ha Morie · Mpharane · Ha `Manko Ha Masekhonyana · Sebetleng · Sebetlaneng · Ha Setotoma · Ha Qoane 	Majara Maseetsa
		F0404	Sekhutlong	Maritintši Mampho
		F0405	 Bolometsa · Ha K'heisara · Ha Makhakhe · Ha Maphoma · Ha Morabe Ha Tšebetso · Mantšonyane · Matebeleng · Thepung · Setanteng · Poqa Ha Makhube · Ha `Mamajoro · Ha Ntšeno · Ha Ratau · Seabela Varter Vaal Ha Reentseng · Ha Seliba · Majakaneng Barstard Hoek · Ha Bereng Matsoho · Ha Matebesi · Ha Tobias Konyelo Ha Tlau Tlau · Maphutšaneng · Sekolong · Tanause · Tomobanka Vaal Bank · Matjelebeng 	Makhube Mahlomola
		F0406	 Ha Tšoetsoane • Mantšonyane • Matsoapong • Meriting • Ha Selomi • Taung Tlhakoaneng • Ha Rashaba • Masianokeng • Ha Ramokoatsi Ha Nkhetheleng • Phuthing • Telite • Try Hoek 	Mphonyo Mabataung
		F0407	Ha Nkhetheleng	Rachabane 'Maletho
		F0408	Ha Mohlakana Libataolong Ha Masunyane Lekhalong Khohloaneng Ha Letsapo Ha Makoili Litenteng Mamantšo Lihaboreng Thotaneng Matlapaneng Lekhoareng	Moroeng Kamoho
		F0409	 Ha Mothebesoane Marabeng Ha Rabele Metsi Masoana Blue Gums Holy Cross Ha Souru Polateng Tsoating Ha Moshe Ha Nkau Ha Tšolo Khohlong Machoaboleng Matlaleng Morobong Sethaleng Qhalising Lithakong Thibella 	Nteko 'Makhapets
		F0410	 Moeaneng · Ha Malatsa · Ha Lehasa · Ha Falatsa · Ha Sekatle · Ha Ramatlalla Matsatseng · Phatlalla · Seteisheneng · Lekhalong · Ha Litaba 	'Mamorena Seqao
		F0411	 Ha Kalele · Khubetsoana Ha Sooko · Ha Masene Ha Tomose · Ha Paki Skepsel Likhakeng Ha Motobeki · Ha Soko Motsemocha · Ha Soko Phuthing Ha Soko Thotaneng · Ha Tomose · Ha Motee · Ha Nthama · Ha Raleafe Ha Rankali · Ha Sello Letlatsa · Ha seroala · Ha Mpeli · Khohlong Ha Sethunya Khorong Ha Sello Letlatsa · Likoaeng · Ha Raseipone · Ha Putsoa · Mafika Lisiu Ha Pitso · Fouresmith · Tšanana · Ha Rabotseetse 	Mosaola Tšotleho

National constituency	Community council name and code	ED name and code	Villages	Names of councillors
Qaqatu No. 60	F05 Teke	F0501 Monyameng	Khokhotsing	Tumane Letlantla
			• Ha Noto • Ha Moiketeki	
		F0502 Ha Salemane	• Ha Moseneke • Ha Salemane	Mahooana Ralekhetla
			• Ha Ramolahlehi • Ha Moroke	
		F0503 Ha Monehela	Makhesuoeng	'Manapo Mohale
			• Ha Nthoa-Ntšo • Ha Suoane • Ha Ramoroa	
			Matebeleng	
		F0504 Ha Selemo	· Ha Selemo · Mootsinyane · Mabula · Mateisi	Leburu Ts'oeu
			Makunyapane	
			Khalo Lekhoaleea Lelinyane	
		F0505 Makilanyaneng	Makilanyaneng	Thomas Khoele
			Maqhatseng	
		F0506 Ha Ramonyatsi	Qhobosheaneng	'Matsebang Nkob
			Ha Ramonyatsi	
		F0507 Ha Lecheche	· Ha Mosiane · Ha Lecheche · Tšoeneng · Matebeleng	Makoinihi Maliehe
		F0508 Ha Mokali-Mots'o	Motlomong	'Molaoa J. 'Molaoa
		F0509 Ha Pekenene	Thaba Phiri	'Mamenyame Mafethe
				Nominated Chiefs
				Bereng Moshoeshoe
				'Mualle Potsane

ADMINISTRATION

National constituency	Community council name and code	ED name and code	Villages	Names of councillors
Qaqatu No. 60	Mootsinyane F06	F 0601	• Mok'hopha • Ha Make • Ha Monare • Ha Motee	Teboho Tlali
		-	• Ha-Peter • Ha Tsela • Likhohlong Ha Motjamela	
		F0602	· Ha-Raisa · Ha Tšola · Likotsi · Thaba-Bosiu	Letlamore Mabetha
		F0603	• Fika-la-Tšoene • Moreneng • Moeaneng	'Maeketsang Tsoeute
		F0604	Ha-Mocheko	Zonela Comene
		F0605	Raqoatha	Tsiu Mpheulane
			Bochabela • Tsekong • Moreneng • Ntee	
		F0606	Seliane Phuthing	Baphuthi Molate
			Marakong	
		F0607	Shalane	'Malereko Lethok
			Khokhotsaneng Borakapane Sekoaing	
		F0608	Tlokoeng Tsieng Mahamong Maqhoathong Marakong	'Mamahatisa Daman
		F0609	• Ha Katiba • Ha Lengau • Ha Qena • Ha Setulo • Maqoathong	Mzoandile Jonan
			• Ha Nzima • Ha Ramothobi • Liqaleng • Matsekaneng • Ha Phasu	
		F0610	• Ha Lesibo • Ha Monyefoli • Ha Maqoatho-Seli • Ha Mothae	Moholoholo Semanam
			Litsoeneng • Matebeleng • Ha Makhaola • Ha Sentso	
			Ha Tsietsi Ha Sebothama	
		F0611	Taung	'Makamoho Mpokath
			• Ha Mophako • Ha Mohau • Motse-Mocha • Ha Molibeli	
			Ha Makhalanyane	

National constituency	Community council name and code	ED name and code	Villages	Names of councillors
Qaqatu No. 60	Phamong F07	F0701 Meso	• Koti-sephola • Mahlalela • Lithakong • Molemo • Saphau	Motšepe Majames Egelia
			Koethe Tšoeneng	
		F0702 Sealuma	Phalana	Matsoso 'Marethabile Martina
			Ralekhaola	
		F0703 Phiring	Kheleli Thoteng Seteke Likhohloaneng Mokoto	Souru 'Matholang
			Motse-mocha Phiring Mphole Mpobong	
		F0704 Makhabane	· Lethena · Cobo · Makhabane · Tšepong	Molomo Kenneth Sello
			Hekeng Sepotong Ratsoane	
		F0705 Phamong	Makaung	Motiki 'Manthabiseng Flora
			Makara Putsoane Ntloana Thoteng	
		F0706 Qacha	· Qacha · Mats'eseng · Lipakela	Phako 'Makananelo Age
		F0707 Lempe	Malephane Janefeke Liboti	Moshoaotsi Lekeba Benedic
		F0708 Bethel	Tlapa-letšotso	Koali Phakamile Victo
		F0709 Tankele	Ntoi • Thepung • Lipeleng • Tlhakoaneng	Ponoane 'Matlokotsi Gemina
			Maqalikeng	
			Tankele	

ADMINISTRATION

National constituency	Community council name and code	ED name and code	Villages	Names of councillors
Mpharane No. 61	Thaba-Mokhele	F0801 Ntjepeleng	• Kaphe • Mphena • Tepa • Matibi • Faskere	'Makhanyane Khanyane
	F08		Ramatlali Phohlokong Sekiring Sepinare	
			Ntsirele	
			Lehlakeng	
		F0802 Ponts'eng	Pekenene Pontšeng Ramosoueu Nkone	Mohalalitoe Pakela
			Pakela	
		F0803 Phala	Phala Linokong Rasebolelo Thabana-Ntšonyana	'Manthatisi Makopong
			Kolobere • Moloche • Tšese • Mabaka • Lekhalong	
			Soere	
		F0804 Liphofung	Lifateng Ntširele Makutoane Makhalong	'Mamoeketsi Motsoloane
			Kopialena Ralijeng Lisene	
		F0805 Belemane	Masita Folatsane Mahlalela Moeletsi Mats'eo	'Mamoleboheng Lesihlo
		F0806 Maqoala	Senekane Belemane Maqeba Draai Hoek	'Mathabo Hlakanyane
			Tutulung	
		F0807 Lithabaneng	Mosika	Buno Mosiuoa
			· Qoane · Maboneng · Nyakane · Thetela	
			Mothetho	
		F0808 Lefikeng	Sehlabaneng	Nkoane Lebakae
		F0809 Thaba-Tšoeu	Ratšoeu Matebeleng Khanyane Ralebakeng	
		F0810 Nkoboto	Lefikeng	'Mapalesa Monyatsi
		F0811 Lithakaling	Nk'unk'u Seabata Rankh'enk'u Khang-ka-khotso	Thabiso Matlanyane
			Letlapeng	
			Nkoboto Patisa Sehloho Mosotho	'Makeletso Ramollo
			Matsekeng Lithakaling Chefa	

National constituency	Community council name and code	ED name and code	Villages	Names of councillors
Ketane No. 62	Qobong F09	F0901 Ha-Kori	• Ha Sekhohola • Letlapeng • Ha Raseboko	Rameno Posholi
			• Ha Litsibana • Ha Kori • Ha Rabosiu	
		F0902 Nohana Clinic	Ha Maponyane Boiketlo Motelisoana Lipeneng	Tokonye Kotelo
			Ha Sethobane	
		F0903 Mafika-Lisiu	Mokeke	Nyatso Mosia
			Mothaba Lesokoaneng	
		F0904 Qaqatu	• Ha Moseneke • Ha Ramolahlehi • Ha Salemane • Likolobeng	Qeto Lepolesa
			Matsatsaneng	
		F0905 Thibella	Matlapaneng	'Mabolokang Phafoli
		F0906 Tlhabeli	Ha Lesoli Mokibeng Matloko Lichecheng Ha Timpane	Matebesi Matebesi
			Sekolong Lithabaneng	
			Motse-mocha	
			Seshoaing	
		F0907 Tsuinyane	Tsuinyane	Malefetsane Sello
			Mama Biafa Khoathing Ha Nyape	
		F0908 Qobong	Ha Maama	'Matebello Ranyali
			Moreneng	
			Tsaoapo-le-Bolila	
		F0909	Seithati Lierefeng	S. Sehlatsana
			Khubetsoana	
		F0910	Nohana	'Mabokang
		F0911	Mokeke Litšiloaneng Rhodesia Thaba-Letau Khakhane	M. Monyaoe
			Moreneng Lefuma Lihlohong Lefarung Lekhalaneng	
			Try Hoek	

ADMINISTRATION

National constituency	Community council name and code	ED name and code	Villages	Names of councillors
Ketane No. 62	F10 Qhoobeng	F1001 Qhoobeng	• Ha Oetsi • Hukustata • Ha Oetsi • Thabang-Bosiu	'Mamothenyase
			Ha Hlalele	Masasa
		F1002 Ha Salemane	Lekhalong Ha Masiba Ha Rampoti Ha Tlokofa	'Mathabiso Seleke
			Ha Motseki	
		F1003 Ha Mpache	Ha Makhoana Letlapeng Ha Mpache Motse-Motse	Lesala Matlokotsi
			• Ha Mphekeleli • Ha Setofolo Qhoobeng • Ha Jane Tjotjo	
		F1004 Majapereng	Ha Serokola	Tefo Mojapela
			Ha Sibi-Sibi	
		F1005 Ha Mothibi	Ha Selaelae	'Mathabiso Mohlekoa
			Marotobolong	
		F1006 Ha Simon	Ketanyane Ha Pontšo Poriki Ketanyane Letlapeng Ketanyane	'Mathabiso 'Mohlekoa
		Ha Hlalele	• Lekhalong Ha Pitikoane • Ha Simon • Ha Hlalele	(Acting)
		F1007 Ha Nthamae	• Ha Kotsoana • Ha Nthamae • Ha Ralekhoasa • Ha Rantoetsi	'Matšepang Mphale
			• Ha Teleki • Ha Khojane • Ha Tau	
		F1008 Qhoobeng	Qhoobeng Ha Letsie Ha Polile Ha Qoboko Ha Tiheli	'Mathapelo Ranchobe
		Ha Letsie	Phuthing Likoaeng	
			Matsatseng Ha Ntjanyana	
			• Ha Makatla • Ha Ntjanyana • Ha Nompilo	
		F1009 Khakhathane	• На Rangoajane • Bolometsa • Sekhoko • Matsatseng Ha Lefuma	Nako Rangojane
			Koting-sa-Matsa	

Names of councillors	Villages	ED name and code	Community council name and code	National constituency
Khomongoe Motlatsi		F1101	Seroto F11	Ketane No. 62
Mphau Jara Elias		F1102		
Moesa Lira Andreas		F1103		
Maqoabikane Setereso Luka		F1104		
Pata Matebello Mpolokeng		F1105		
Monaheng 'Mathuso		F1106		
Lehasa Thamae		F1107		
Makhala 'Matsekiso		F1108		
-		F1109		
-		F1110		
-		F1111		

ADMINISTRATION

National constituency	Community council name and code	ED name and code	Villages	Names of councillors
Hloahloeng No. 63	Likhutlong F12	Malane F1201	• Ha Makitimisi • Ha Malane Moreneng • Ha Sello	Maieane Tefo
			Ha Nketsi Ha Sekoali Ha Tšiu	
		Thabana-Liphofu F1202	Lithokoa	'Maitumeleng Mokete
			Moreneng Litooaneng Makhalong Botula	
			Sekhoneng	Kano Phate
		Tumo F1203	• Ha Ralemati • Ha Lesuoa • Ha Stene • Motse - Mocha	
			• Ha Molato • Ha Letlatsa • Ha Kano • Ha Tumo	
			Ha Maritinyane	
		Lepekola F1204	Ha Lepekola	Mosola Nkonyana
			Moeling	
		Ha Sekhebetlela F1205	Moreneng Lekholoa	'Mamothe Hlomeli
			Makheka	
		Top F1206	Qapane Likhutlong Matholoane Makhalong	Molahlisa Chere
			Nkoebe	
			Molise Mokhele Mokopu Mokutoane	
			• Luka • Khosi • Makhasi • Botjeko • Moeling	
		Ha Khajoane F1207	Masoleng	'Malerato Katiba
			Tota	
		Ha Ntja F1208	• Ha Ramafole • Ha Ntaoana • Ha Ntja • Ha Mofona	'Matiisetso Tseole
			Ha Makoae	
		Sefateng F1209	Ha Mahike	'Matumelo

lational constituency	Community council name and code	ED name and code	Villages	Names of councillo
Hloahloeng No. 63	Nkau F13	F1301 Hloahloeng	Hloahloeng Ha Nkau Ha Kojana Pitseng Ha Reli	Mosotho 'Masebabats
			Phuthing Ha Mphuthela	
			Ha Mosotho	
			Matliseng Ha Molele	
		F1302 St. Sebastian	Ha Phafoli	Mabote Mahlomol
			Lithakong Ha Jopo	
			Monkhoaneng Ha Motsie Khohlong Ha Phafoli	
			Lilibaneng	
		F1303 Phafoli	Ha 'Mabatho Lichecheng Ha Moleleki	Motsamai Thakh
			Motse-Mocha Ha mothepu Lithabaneng Ha 'Mathabo	
			Matlapeng Ha 'Mathabo	
		F1304 'Mabatho	Khilibiting Ha Ralebona	Kau 'Mamohlokoa
		F1305 Khilibitling	Sehaula Ha Makoanye	
		Ha Ralebona	Ha Matlokoa Ha Setihotlelo Ha Ralebona	
		F1306 Ha Ntoane	Ha Ntoane	Khope 'Maleshor
			Malumeleng	
		F1307 St. Andrew	Ha Emile	'Malebona Lebo
			Ha Ntozimbi	
		F1308 Lumaluma	Leribe	Mokali Sele
			Lithakong Ha 'Matsa	
		F1309 Mokotso	• Ha Mokotso • Ha Nkopane • Khorong Ha Seo • Ha Kahlolo	Mokotso 'Makaral
			Thabong Ha Mokotso	
		F1310 St. Julius	Ha Boroko	Pitso Pho
			Mafielong • Kerekeng Ha Liau • Ha Moepholi	
		F1311 St Joseph	Ha Lechesa	Tšukulu Tlolo
			• Ha Pholo • Tšolo • Ha Rankhoba • Ha Rabele	Nominated Chie
			Khubetsoana Ha Lechesa	Nonyana 'Matebol

Mohale's Hoek District Council Information Handbook 2009

ADMINISTRATION

National constituency	Community council name and code	ED name and code	Villages	Names of councillors
Hloahloeng No. 63	Qabane F14	F1401	Tiping	
			Phula-likhama Litejaneng Qoloane Phuthing Moisa	
			Kokoane Makokoane Mokoallong	
		F1402	Setofolo	
		F1403	Khamakhamane Letumonyane Setlhotlelo	
		F1404	Seketsing	
			Malehlokoaana	
		F1405	Ts'osane Setebatebe Bareng Morutlho	
		F1406	Molisana Letlapeng	
		F1407	· Letsoapong · Mpolokoana · Leribe · Seilane	
		F1408	Polosi Rantaoleng Sek'heni Shaoli Ratake	
		F1409	Sethaleng	
		F1410	· Litsoeneng · Oalatsa · Molomo · Moreneng · Moeaneng	
			Sekhutlong	
		F1411	Motaneng	
			Sekameng	

COUNCIL

District	Council Mohale's Hoek
1.	Khopiso Tšiloane (Chairperson)
2.	Nkoane Lebakae (Deputy)
3.	Daniel Ratolo
4.	'Matiisetso Matsie
5.	'Nyane Rakolobe
6.	'Mammota A. Sehlabaka
7.	Phakiso E. Thamae
8.	Joseph T. Mosaola
9.	'Maletho Rachabane
10.	Leburu M. Tšoeu
11.	'Manapo Mohale
12.	Tšiu Mpheulane
13.	Baphuthi Molato
14.	'Manthabeleng Motiki
15.	Kenneth Molomo
16.	'Manthatisi Makopong
17.	'Marefuoe 'Muso
18.	Matebesi Matebesi
19.	Nako B. Rangoajane
20.	Tefo Mojapela
21.	Motlatsi E. Khomonngoe
22.	Potsanyane M. Sehloho
23.	Kano P. Phate
24.	Tšiu J. Moshoeshoe
25.	Seleso A Mokali
26.	Tloloko A. Tšukulu
27.	'Mathabang J. Mathibeli
28.	Paleo D. Diau
29.	Malebanye Malebanye (Chief representative)
30.	Motlatsi Letsie (Chief representative)

HIV &	AIDS Committee
1.	'Marefuoe 'Muso
2.	'Nyane Rakolobe
3.	'Manthabeleng Motiki
4.	Baphuthi Molato
Planni	ng and Finance Committee
1.	Khopiso Tšiloane
2.	'Manthabeleng Motiki
3.	'Nyane Rakolobe
Land a	dministration
	Tloloko Tšukulu 'Maletho Bachahane
2.	Tloloko Tšukulu 'Maletho Rachabane Motlatsi Khomonngoe
	'Maletho Rachabane Motlatsi Khomonngoe nment
2. 3. Enviro 1.	'Maletho Rachabane Motlatsi Khomonngoe nment Kenneth Molomo
2. 3. Enviro 1. 2.	'Maletho Rachabane Motlatsi Khomonngoe nment Kenneth Molomo 'Manthatisi Makopong
2. 3. Enviro 1. 2.	'Maletho Rachabane Motlatsi Khomonngoe nment Kenneth Molomo
2. 3. Enviro 1. 2.	'Maletho Rachabane Motlatsi Khomonngoe nment Kenneth Molomo 'Manthatisi Makopong
2. 3. Enviro 1. 2. 3.	'Maletho Rachabane Motlatsi Khomonngoe nment Kenneth Molomo 'Manthatisi Makopong Motlatsi Letsie
2.	'Maletho Rachabane Motlatsi Khomonngoe Inment Kenneth Molomo 'Manthatisi Makopong Motlatsi Letsie 'Matiisetso Matsie

Mohale's Hoek District Council

BCI



MOHALE'S HOEK
DISTRICT COUNCIL





Publisher's contact details, Maseru:

Ministry of Local Government, P.O. Box 686, Maseru 100, Lesotho. Tel.: +266 22 325331 Fax: +266 22 311269

Contact details, Mohale's Hoek: District Council, P.O. Box 32, Mohale's Hoek, Lesotho. Tel.: +266 22 785 338/9